HISTORIC PRESERVATION ADVISORY BOARD MEETING AGENDACO HISTORIC PRESERVATION ADVISORY BOARD MEETI CITY HALL, 385 SOUTH GOLIAD, ROCKWALL, TEXAS FEBRUARY 20, 2025 IN THE CITY COUNCIL CHAMBER FEBRUARY 20, 2025 IN THE CITY COUNCIL CHAMBERS AT 6:00 PM

(I) CALL TO ORDER

(II) **OPEN FORUM**

This is a time for anyone to address the Historic Preservation Advisory Board (HPAB) on any topic that is not already listed on the agenda for a public hearing. Per the policies of the City of Rockwall, public comments are limited to three (3) minutes out of respect for the time of other citizens. On topics raised during the OPEN FORUM, please know that the Historic Preservation Advisory Board (HPAB) is not permitted to respond to your comments during the meeting per the Texas Open Meetings Act.

(III)**CONSENT AGENDA**

These agenda items are administrative in nature or include cases that meet all of the technical requirements stipulated by the Unified Development Code (UDC) and Chapter 38, Subdivisions, of the Municipal Code of Ordinances, and do not involve discretionary approvals.

(1) Approval of Minutes for the November 21, 2024 Historic Preservation Advisory (HPAB) meeting.

(IV)PUBLIC HEARING ITEMS

This is a time for anyone to speak concerning their issues with a public hearing case. If you would like to speak regarding an item listed in this section, please submit a Request to Address the Historic Preservation Advisory Board (HPAB) (i.e. the yellow forms available at the podium or from staff). The Historic Preservation Advisory Board Chairman will call upon you to come forward at the proper time or will ask if anyone in the audience would like to speak. Please limit all comments to three (3) minutes out of respect for the time of other citizens.

(2) H2025-002 (HENRY LEE)

Hold a public hearing to discuss and consider a request by Rex Latham on behalf of Mark Latham for the approval of a Certificate of Appropriateness (COA) for a Fence for a Medium Contributing Property being a 0.17-acre tract of land identified as being a portion of Lots 1, 2, & 3, Block H, Epstein Addition, City of Rockwall, Rockwall County, Texas, situated within the Old Town Rockwall (OTR) Historic District, zoned Multi-Family 14 (MF-14) District, addressed as 310 S. Fannin Street, and take any action necessary.

(3) H2025-003 (BETHANY ROSS)

Hold a public hearing to discuss and consider a request by Kelli Walker for the approval of a Certificate of Appropriateness (COA) for an Addition to a Low Contributing Property being a 0.25-acre tract of land identified as Block 120E of the B. F. Boydston Addition, City of Rockwall, Rockwall County, Texas, situated within the Old Town Rockwall (OTR) Historic District, zoned Single-Family 7 (SF-7) District, addressed as 603 E. Rusk Street, and take any action necessary.

(4) H2025-004 (BETHANY ROSS)

Hold a public hearing to discuss and consider a request by Kelli Walker for the approval of a Small Matching Grant for an Addition to a Low Contributing Property being a 0.25-acre tract of land identified as Block 120E of the B. F. Boydston Addition, City of Rockwall, Rockwall County, Texas, situated within the Old Town Rockwall (OTR) Historic District, zoned Single-Family 7 (SF-7) District, addressed as 603 E. Rusk Street, and take any action necessary.

(5) H2025-005 (BETHANY ROSS)

Hold a public hearing to discuss and consider a request by Kelli Walker for the approval of a Building Permit Fee Waiver for an Addition to a Low Contributing Property being a 0.25-acre tract of land identified as Block 120E of the B. F. Boydston Addition, City of Rockwall, Rockwall County, Texas, situated within the Old Town Rockwall (OTR) Historic District, zoned Single-Family 7 (SF-7) District, addressed as 603 E. Rusk Street, and take any action necessary.

(6) H2025-006 (ANGELICA GUEVARA)

Hold a public hearing to discuss and consider a request by Kevin McNeely for the approval of a Certificate of Appropriateness (COA) for Roof Replacement and Detached Garage for a High Contributing Property being a 0.27-acre parcel of land identified as Lot B, Block 12, F&M Addition, City of Rockwall, Rockwall County, Texas, situated within the Old Town Rockwall (OTR) Historic District, zoned Single-Family 7 (SF-7) District, addressed as 505 Williams Street, and take any action necessary.

(7) H2025-007 (ANGELICA GUEVARA)

Hold a public hearing to discuss and consider a request by Kevin McNeely for the approval of a <u>Small Matching Grant</u> for a Roof Replacement for a High Contributing Property being a 0.27-acre parcel of land identified as Lot B, Block 12, F&M Addition, City of Rockwall, Rockwall County, Texas, situated within the Old Town Rockwall (OTR) Historic District, zoned Single-Family 7 (SF-7) District, addressed as 505 Williams Street, and take any action necessary.

(8) H2025-008 (ANGELICA GUEVARA)

Hold a public hearing to discuss and consider a request by Kevin McNeely for the approval of a <u>Building Permit Fee Waiver</u> for a *Roof Replacement* for a *High Contributing Property* being a 0.27-acre parcel of land identified as Lot B, Block 12, F&M Addition, City of Rockwall, Rockwall County, Texas, situated within the Old Town Rockwall (OTR) Historic District, zoned Single-Family 7 (SF-7) District, addressed as 505 Williams Street, and take any action necessary.

(9) H2025-009 (ANGELICA GUEVARA)

Hold a public hearing to discuss and consider a request by Kevin McNeely for the approval of a <u>Building Permit Fee Waiver</u> for a Detached Garage on a High Contributing Property being a 0.27-acre parcel of land identified as Lot B, Block 12, F&M Addition, City of Rockwall, Rockwall County, Texas, situated within the Old Town Rockwall (OTR) Historic District, zoned Single-Family 7 (SF-7) District, addressed as 505 Williams Street, and take any action necessary.

(V) DISCUSSION ITEMS

These items are for discussion between staff and the Historic Preservation Advisory Board (HPAB) and relate to administrative information and/or cases that will come forward for action or public hearing at a future Historic Preservation Advisory Board meeting. Public comment on these cases can take place when these items are considered for action by the Historic Preservation Advisory Board.

(10) Update from Historic Preservation Officer (HPO) regarding historic projects. (RYAN MILLER)

(VI) ADJOURNMENT

The City of Historic Preservation Advisory Board (HPAB) reserves the right to adjourn into executive session at any time to discuss any matters listed on the agenda above, as authorized by Texas Local Government Code §55.071 (Consultation with City Attorney) or any other exception allowed under Chapter 551 of the Texas Local Government Code.

This facility is wheelchair accessible and accessible parking spaces are available. Request for accommodations or interpretive services must be made 48 hours prior to this meeting. Please contact the City Secretary's Office at (972) 772-6406 for further information.

I, Melanie Zavala, Planning and Zoning Coordinator for the City of Rockwall, Texas, do hereby certify that this Agenda was posted at City Hall, in a place readily accessible to the general public at all times, on <u>*February* 14</u>, 2025 at 5:00 PM, and remained so posted for at least 72 continuous hours preceding the scheduled time of said meeting.

MINUTES A HISTORIC PRESERVATION ADVISORY BOARD MEETING CITY HALL, 385 SOUTH GOLIAD, ROCKWALL, TEXAS NOVEMBER 21, 2024 IN THE CITY COUNCIL CHAMBERS AT 6:00 PM

I.CALL TO ORDER

Chairman Tiffany Miller brought the meeting to order at 6:00PM. Board members present were Sarah Freed, Haydon Frasier, Ben Lewis, Steve Gaskin and Allison McNeely. Staff members present were Director of Planning and Zoning Ryan Miller, Senior Planner Henry Lee, Planner Bethany Ross, Planning Technician Angelica Guevara and Planning Coordinator Melanie Zavala.

II.OPEN FORUM

This is a time for anyone to address the Historic Preservation Advisory Board (HPAB) on any topic that is not already listed on the agenda for a public hearing. Per the policies of the City of Rockwall, public comments are limited to three (3) minutes out of respect for the time of other citizens. On topics raised during the OPEN FORUM, please know that the Historic Preservation Advisory Board (HPAB) is not permitted to respond to your comments during the meeting per the Texas Open Meetings Act.

Chairman Miller opened the open forum and asked if anyone who wished to speak to come forward at this time; there being no one indicating such, Chairman Miller closed the open forum.

III.CONSENT AGENDA

These agenda items are administrative in nature or include cases that meet all of the technical requirements stipulated by the Unified Development Code (UDC) and Chapter 38, Subdivisions, of the Municipal Code of Ordinances, and do not involve discretionary approvals.

1. Approval of Minutes for the September 19, 2024 Historic Preservation Advisory (HPAB) meeting.

Board Member Freed made a motion to approve the Consent Agenda. Board Member Lewis seconded the motion which passed by a vote of 7-0.

IV.PUBLIC HEARING ITEMS

This is a time for anyone to speak concerning their issues with a public hearing case. If you would like to speak regarding an item listed in this section, please submit a Request to Address the Historic Preservation Advisory Board (HPAB) (i.e. the yellow forms available at the podium or from staff). The Historic Preservation Advisory Board Chairman will call upon you to come forward at the proper time or will ask if anyone in the audience would like to speak. Please limit all comments to three (3) minutes out of respect for the time of other citizens.

2. H2024-025 (HENRY LEE)

Hold a public hearing to discuss and consider a request by Annette Lall on behalf of HIS Covenant Children, Inc. for the approval of a Certificate of Appropriateness (COA) for exterior alterations for a Landmark Property being a 0.689-acre tract of land identified as a portion of Lots A & B, Block 2, Griffith Addition, City of Rockwall, Rockwall County, Texas, zoned Downtown (DT) District, addressed as 303 E. Rusk Street, and take any action necessary.

Senior Planner Henry Lee provided a brief summary in regards to the applicants request. The applicant is requesting a Certificate of Appropriateness (COA) for exterior alterations for a Landmarked property. A bit of background for the property, the historic significance is for the architectural engineering. It was built in 1913 and has had multiple alterations over the year. The applicant had asked for the same request back in March and the applicant needed additional time however, the Historic Preservation Advisory Board (HPAB) ultimately denied the request. It was submitted again on August 8th and they had submitted a new request and was ultimately denied on September 19th. The HPAB wanted to see a quote for the stain glass windows which was not provided and a timeline of when that would be completed. With this new request they want to install 73 new windows and repair and replace all the stained-glass windows. Replace six (6) doors and repair the tower molding since there is damage. They're replacing all seventy-three (73) of the existing windows with plan glass vinyl windows. They have added a quote showing the timeline, as well as how the windows will look for each of them. The vinyl would not be characteristic to the time of that period therefore it would not appear to meet the guidelines for the Historic Preservation Advisory Board (HPAB). The quote for the stained-glass windows have changed a bit. They're still requesting to do it in phases. They're also requesting to do fiber glass doors and appear to be mid-century modern in design and are not characteristics of the Spanish mission style of the primary structure. Given this it does not appear to meet the guidelines for the HPAB. Lastly, for the molding they did provide the same quote and timeline for the mold and they did explain the materials to repair the molding and replace it would be a more modern material. This wouldn't be typical for the time period but they will be painting it to match the molding in terms of appearance. Given that it is a material that is different or typical from that time period it does not appear to meet the standards.

Annette Lall 102 N. Fannin Street Rockwall, TX 75087

Mrs. Lall came forward and explained that she had requested this prior and was asked to bring a timeline for the stained-glass windows. Explained that the look will be the same and will look like the original doors.

Chairman Miller opened the public hearing and asked if anyone who wished to speak to come forward at this time.

65		Heath Jackson
66		413 Cattle Barron Drive
67		Heath, TX 75032
68 69 70		Mr. Jackson came forward and explained how they would install the product.
70 71 72		Board member Frasier asked if the windows will look the same on the outside.
73 74 75		Chairman Miller asked if anyone else wished to speak to come forward at this time, there being no one indicating such Chairman Miller closed the public hearing and brought the item back for discussion or action.
76 77 78		Director of Planning and Zoning Ryan Miller explained that any changes would have to be reported to the National Registry as well as Texas Historical Commission.
79 80		Board member Gaskin asked if they would allow vinyl.
81 82		Chairman Miller made a motion to deny H2024-025.Board member Freed seconded the motion which was denied by a vote of 7-0.
83 84	V.	DISCUSSION ITEMS
85 86 87 88		These items are for discussion between staff and the Historic Preservation Advisory Board (HPAB) and relate to administrative information and/or cases that will come forward for action or public hearing at a future Historic Preservation Advisory Board meeting. Public comment on these cases can take place when these items are considered for action by the Historic Preservation Advisory Board.
89 90	3.	Update from Historic Preservation Officer (HPO) regarding historic projects. (RYAN MILLER)
91 92	V	I. <u>ADJOURNMENT</u>
93 94		Chairman Miller adjourned the meeting at 6:21PM
95 96 97 98		PASSED AND APPROVED BY THE HISTORICAL PRESERVATION ADVISORY BOARD OF THE CITY OF ROCKWALL, TEXAS, THIS THEDAY OF2024.
99 100 101 102 103		TIFFANY MILLER, CHAIRMAN
104 105 106	1	ATTEST: MELANIE ZAVALA, PLANNING COORDINATOR



CITY OF ROCKWALL

HISTORIC PRESERVATION ADVISORY BOARD CASE MEMO

PLANNING AND ZONING DEPARTMENT 385 S. GOLIAD STREET • ROCKWALL, TX 75087 PHONE: (972) 771-7745 • EMAIL: PLANNING@ROCKWALL.COM

TO:	Historic Preservation Advisory Board
DATE:	February 20, 2025
APPLICANT:	Rex Latham
CASE NUMBER:	H2025-002; Certificate of Appropriateness (COA) for 310 S. Fannin Street

SUMMARY

Hold a public hearing to discuss and consider a request by Rex Latham on behalf of Mark Latham for the approval of a <u>Certificate</u> <u>of Appropriateness (COA</u>) for a Fence for a Medium Contributing Property being a 0.17-acre tract of land identified as being a portion of Lots 1, 2, & 3, Block H, Epstein Addition, City of Rockwall, Rockwall County, Texas, situated within the Old Town Rockwall (OTR) Historic District, zoned Multi-Family 14 (MF-14) District, addressed as 310 S. Fannin Street, and take any action necessary.

BACKGROUND

According to the 2017 Historic Resource Survey, the subject property is classified as a Medium-Contributing Property. The 1,803 SF single-family home – situated on the subject property at 310 S. Fannin Street – was constructed circa 1905 with National Folk stylistic influences. The subject property is a part of Old Town Rockwall (OTR) Historic District, and was annexed prior to 1900 based on the October 1900 Sanborn Maps. The 2017 Historic Resource Survey also states that the porch supports have been replaced and the non-historic window screens have been altered. On December 21, 2023, the Historic Preservation Advisory Board (HPAB) approved a Certificate of Appropriateness (COA) [Case No. H2023-023] to replace the windows on the subject property.



SUBJECT PROPERTY: OCTOBER 2022

PURPOSE

The applicant is requesting approval of a <u>Certificate of Appropriateness (COA)</u> for the purpose of permitting the installation of a fence on the single-family home.

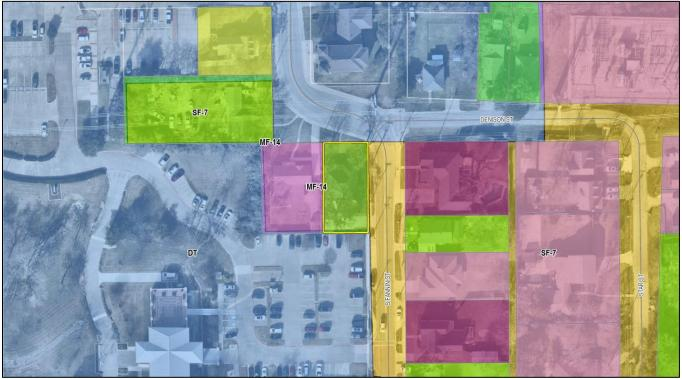
ADJACENT LAND USES AND ACCESS

The subject property is located at 310 S. Fannin Street. The land uses adjacent to the subject property are as follows:

- <u>North</u>: Directly north of the subject property is S. Fannin Street, which is identified as a *Minor Collector* on the City's Master Thoroughfare Plan contained in the OURHometown Vision 2040 Comprehensive Plan. North of this is the boundary for the Old Town Rockwall (OTR) Historic District. Beyond this are three (3) lots (*i.e. 201, 203, and 305 S. Fannin Street*) belonging to the Divine Peace Evangelical Lutheran Church that are all zoned Downtown (DT) District.
- <u>South</u>: Directly south of the subject property is the Rockwall City Hall Addition, which is on a 7.34-acre parcel of land that was established in 2001. Situated on this property is Rockwall City Hall. Beyond this are 16 townhomes (*i.e. 402, 404, 406 & 408 Fannin Street*) that are zoned Downtown (DT) District. South of this is 0.1760-acre parcel of land (*i.e. 410 S. Fannin Street*), zoned Downtown (DT) District, and is classified as a *High-Contributing Property*. Beyond this is E Kaufman Street, which is identified as a *R2 (i.e. residential, two [2] lane, undivided roadway*) on the City's Master Thoroughfare Plan contained in the OURHometown Vision 2040 Comprehensive Plan.

- *East*: Directly east of the subject property is S. Fannin Street, which is identified as a *Minor Collector* on the City's Master Thoroughfare Plan contained in the OURHometown Vision 2040 Comprehensive Plan. Beyond this is a 0.3210-acre parcel of land (*i.e. 311 S. Fannin Street*), zoned Single-Family 7 (SF-7) District, and classified as a *Low-Contributing Property*. East of this is a 0.1607-acre parcel of land (*i.e. 304 Star Street*), zoned Single-Family 7 (SF-7) District, and classified as a *Non-Contributing Property*.
- <u>West</u>: Directly west of the subject property is a 0.230-acre parcel of land (*i.e. 308 S. Fannin Street*), zoned Multi-Family 14 (MF-14) District, and classified as a *Non-Contributing Property*. West of this is the boundary of the Old Town Rockwall (OTR) Historic District. Beyond this is the Rockwall City Hall Addition, which is on a 7.34-acre parcel of land that was established in 2001. Situated on this property is Rockwall City Hall. Further west is S. Goliad Street, which is identified as a P3U (*i.e. principal arterial, three [3] lane, undivided roadway*) on the City's Master Thoroughfare Plan contained in the OURHometown Vision 2040 Comprehensive Plan.

<u>MAP 1</u>: LOCATION MAP YELLOW: SUBJECT PROPERTY



CHARACTERISTICS OF THE PROJECT

The applicant is proposing install a six (6) foot wood fence along the southern property line. The applicant has indicated that the purpose of the fence will be to provide screening from the City Hall parking lot located south of the property. In addition, the proposed site plan depicts the location of the fence and that it shall <u>not</u> extend past the façade of the home towards S. Fannin Street.

CONFORMANCE TO THE HISTORIC DISTRICT GUIDELINES & CITY'S CODES

According to Subsection 06.03(F), *Certificate of Appropriateness (COA) for Alteration or New Construction*, of Article 05, *District Development Standards*, of the Unified Development Code (UDC), "(t)he provisions of this ordinance [*Historic Overlay (HOV) District*] shall apply only to those properties ... which meet the following criteria: [1] either be a designed historical landmark or be wholly or partially located within a designated historic district, and [2] either be a contributing property as defined by *Subsection B* or be located within 200-feet of a contributing property." In this case, the subject property meets all of the criteria for a property that would require a Certificate of Appropriateness (COA). Specifically, it is situated wholly within the Old Town Rockwall (OTR) Historic District, and is designated as a *Medium-Contributing Property*.

According to Section 07(H), Building Standards, of Appendix D, Historic Preservation Guidelines, of the Unified Development Code (UDC), "(a) fence in the front, side, or rear yards should meet all applicable city codes ... (a)ny fence that requires review must be architecturally compatible in height, materials, color, texture and design with the style and period of the main structure on the lot." According to Subsection 08.02, General Fence Standards, of Article 08, Landscape and Fence Standards, of the Unified Development Code (UDC), "(p)ermitted fencing materials are limited to wood pickets, vinyl coated chain link, wrought iron, decorative metal (i.e. with the appearance of wrought iron but is made of powder-coated steel, aluminum or covered with a corrosion protection finish), brick, stone, split face CMU or burnished block, vinyl, fiberglass composite, and concrete with stone face/form liner." In this case, the applicant is requesting to install a six (6) foot tall wood fence. According to Subsection 06.03(G)(5), Standards of Approval, of Article 05, District Development Standards, of the Unified Development Code (UDC), "...the Historic Preservation Advisory Board (HPAB) must approve the application for a Certificate of Appropriateness (COA) if it determines that ... the application will not adversely affect the character of the site; and the proposed work is consistent with the regulations contained in this section and proposed preservation criteria ..." In this case, the applicant's scope of work appears to be in conformance with the guidelines contained in the Unified Development Code (UDC), and the proposed scope of work does not appear to impair the historical integrity of the subject property nor does it appear to have a negative impact on any of the adjacent properties; however, requests for a Certificate of Appropriateness (COA) are discretionary decisions for the Historic Preservation Advisory Board (HPAB).

NOTIFICATIONS

On February 3, 2025, staff notified 25 property owners and occupants within 200-feet of the subject property. At the time this report was written, staff had not received any notices regarding the applicant's request.

CONDITIONS OF APPROVAL

If the Historic Preservation Advisory Board (HPAB) chooses to approve the request for a <u>Certificate of Appropriateness (COA)</u>, staff would propose the following conditions of approval:

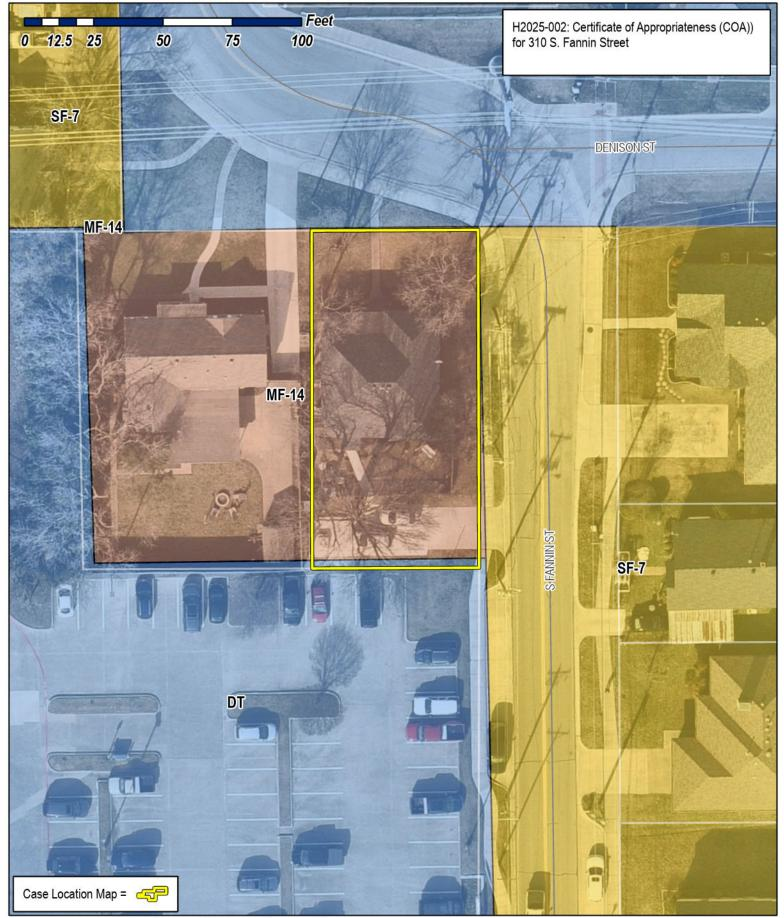
(1) Any construction resulting from the approval of this request shall conform to the requirements set forth by the Unified Development Code (UDC), the International Building Code (IBC), the Rockwall Municipal Code of Ordinances, city adopted engineering and fire codes and with all other applicable regulatory requirements administered and/or enforced by the state and federal government.

	HISTORIC PR BOARD APPL City of Rockwall Planning and Zoning 385 S. Goliad Street Rockwall, Texas 75087	Department	AC	VISORY	NOTE: THE APPL THE CITY UNTIL DIRECTOR DA	ASE NUMBER	CONSIDERED ACCI DIRECTOR HAS SIG :	EPTED BY NED BELOW.
LOCAL LANDMARK E BUILDING PERMIT W SMALL MATCHING G SPECIAL DISTRICTS (SI OLD TOWN ROCKW/ PLANNED DEVELOP	ELECT APPLICABLEJ: ALL HISTORIC (OTR) DISTRICT MENT DISTRICT 50 (PD-50) NTIAL NEIGHBORHOOD OVERI			CONTRIBUTING S LANDMARKED HIGH CONTRIB LOW CONTRIB NON-CONTRIB CURRENT LAND I RESIDENTIAL COMMERCIAL	PROPERTY UTING PROPERTY RIBUTING PROPE JTING PROPERTY JTING PROPERTY	(RTY	Ϋ:	
PROPERTY INFO	RMATION (PLEASE PRINT	[]						
ADDRESS	310 S. 1	-			1.15	2.4		distant a
SUBDIVISION	5.0				LOT		BLOCK	
OWNER/APPLICA	NT/AGENT INFORM		HECK	THE PRIMARY CON	TACT/ORIGINAL	SIGNATURES A	RE REQUIRED]	
IS THE OWNER OF THE	PROPERTY THE PRIMARY CON		AF	PLICANT(S) IS/ARE:	OWNER		NON-PROFIT	RESIDENT
CHECK THIS BOX	IF OWNER AND APPLICANT	ARE THE SAME.		OTHER, SPECIFY				
OWNER(S) NAME ADDRESS PHONE E-MAIL	MARK LA 1010 Adjes Routenil 972-965- MARKOCOL	ATHAM Ad Ct. TX 75087 7070 IEAchoust. Co		PPLICANT(S) NAME ADDRES PHONE E-MAII	310 Port 214-	460-	Farn: Tx 75 6021.	
	(REASON FOR EVAL			EASE PRINT]			C	
CONSTRUCTION TYPE [NEW	CONSTRUCTION				
ESTIMATED COST OF CO	ONSTRUCTION/DEMOLITION OF	F THE PROJECT (IF APPLICA	BLE)	: \$				generally.
FOR LOCAL LANDMARK SIGNIFICANCE, PRESEN	. IN THE SPACE PROVIDED BE EVALUATION & DESIGNATION T CONDITIONS, STATUS, CURF TED WITH THIS APPLICATION.	V REQUESTS INDICATE ANY RENT OR PAST USE(S), ETC.	ADD	DITIONAL INFORMAT	ION YOU MAY HA	VE CONCERN	ING THE PROPER	RTY, HISTORY,
	CANT STATEMENT TO							

I ACKNOWLEDGE THAT I HAVE READ THIS APPLICATION AND THAT ALL INFORMATION CONTAINED HEREIN IS TRUE AND CORRECT TO THE BEST OF MY KNOWLEDGE. FURTHERMORE, I UNDERSTAND THAT IT IS NECESSARY FOR ME OR A REPRESENTATIVE TO BE PRESENT AT A PUBLIC HEARING FOR THIS CASE TO BE APPROVED.

OWNER'S SIGNATURE

APPLICANT'S SIGNATURE





City of Rockwall Planning & Zoning Department 385 S. Goliad Street Rockwall, Texas 75087 (P): (972) 771-7745 (W): www.rockwall.com

The City of Rockwall GIS maps are continually under development and therefore subject to change without notice. While we endeavor to provide timely and accurate information, we make no guarantees. The City of Rockwall makes no warranty, express or implied, including warranties of merchantability and fitness for a particular purpose. Use of the information is the sole responsibility of the user.



City of Rockwall

Planning & Zoning Department 385 S. Goliad Street Rockwall, Texas 75087 (P): (972) 771-7745 (W): www.rockwall.com The City of Rockwall GIS maps are continually under development and therefore subject to change without notice. While we endeavor to provide timely and accurate information, we make no guarantees. The City of Rockwall makes no warranty, express or implied, including warranties of merchantability and fitness for a particular purpose. Use of the information is the sole responsibility of the user.





Case Type: Zoning: Case Address: H2025-002 Certificate of Appropriateness (COA for a Medium Contributing Property Historic Multi-Family 14 (MF-14) District 310 S. Fannin Street



Date Saved: 1/30/2025 For Questions on this Case Call: (972) 771-7745 LATHAM MARK 1010 RIDGE ROAD COURT ROCKWALL, TX 75087

TOVAR JOSE G & FELIPA 1269 S. MUNSON RD ROYSE CITY, TX 75189

RESIDENT 210 HOUSTON ST ROCKWALL, TX 75087

RESIDENT 301 DENNISON ROCKWALL, TX 75087

TOVAR JUSTINO ET UX 303 DENISON ST ROCKWALL, TX 75087

RESIDENT 306 S FANNIN ST ROCKWALL, TX 75087

CAFFEY MICHAEL M 311 S FANNIN ST ROCKWALL, TX 75087

RESIDENT 317 S FANNIN ST ROCKWALL, TX 75087

RESIDENT 402 S FANNIN ST ROCKWALL, TX 75087 BCL REAL ESTATE LLC 103 GROSS RD BLDG A MESQUITE, TX 75149

DIVINE PEACE EVANGELICAL LUTHERAN CHURCH A TEXAS NON-PROFIT CORPORATION 1346 PLEASANT VALLEY ROAD GARLAND, TX 75040

VANILLA BEAN PROPERTIES, SERIES 11 LLC 22 MANOR CT HEATH, TX 75032

> RESIDENT 302 S FANNIN ST ROCKWALL, TX 75087

RESIDENT 305 DENISON ROCKWALL, TX 75087

RESIDENT 308 S FANNIN ST ROCKWALL, TX 75087

MAYS KATHERINE KAYE 313 S FANNIN ST ROCKWALL, TX 75087

CITY OF ROCKWALL ATTN:MARY SMITH 385 S GOLIAD ST ROCKWALL, TX 75087 HUGHES THOMAS P 1209 S LAKESHORE DR ROCKWALL, TX 75087

JOHNSON GREGORY DON AND SANDRA 1390 GOLD COAST DR ROCKWALL, TX 75087

EXODUS 314 INVESTMENTS LLC 221 BLUE HERON LN HEATH, TX 75032

TOVAR JUSTINO & ADELINA 303 DENISON ST ROCKWALL, TX 75087

> RESIDENT 305 S FANNIN ST ROCKWALL, TX 75087

RESIDENT 310 S FANNIN ST ROCKWALL, TX 75087

CULLINS JAMES & SHARON DAY 315 S FANNIN ROCKWALL, TX 75087

> CITY OF ROCKWALL 385 S GOLIAD ST ROCKWALL, TX 75087

PUBLIC NOTICE

Property Owner and/or Resident of the City of Rockwall:

You are hereby notified that the Historic Preservation Advisory Board will consider the following application:

Case No. H2025-002: Certificate of Appropriateness (COA) for 310 S. Fannin Street

Hold a public hearing to discuss and consider a request by Rex Latham on behalf of Mark Latham for the approval of a <u>Certificate of Appropriateness (COA</u>) for a Fence for a Medium Contributing Property being a 0.17-acre tract of land identified as being a portion of Lots 1, 2, & 3, Block H, Epstein Addition, City of Rockwall, Rockwall County, Texas, situated within the Old Town Rockwall (OTR) Historic District, zoned Multi-Family 14 (MF-14) District, addressed as 310 S. Fannin Street, and take any action necessary.

For the purpose of considering the effects of such a request, the Historic Preservation Advisory Board will hold a public hearing on <u>Thursday, February 20, 2025 at</u> 6:00 PM. This hearing will be held in the City Council Chambers at City Hall, 385 S. Goliad Street.

As an interested property owner, you are invited to attend these meetings. If you prefer to express your thoughts in writing please return the form to:

Henry Lee Rockwall Planning and Zoning Dept. 385 S. Goliad Street Rockwall, TX 75087

You may also email your comments to the Planning Department at planning@rockwall.com. If you choose to email the Planning Department please include your name and address for identification purposes.

Your comments must be received by <u>Thursday, February 20, 2025 at 4:00 PM</u> to ensure they are included in the information provided to the Historic Preservation Advisory Board.

Sincerely,

Ryan Miller, AICP Director of Planning & Zoning

- · - PLEASE RETURN THE BELOW FORM - · - ·

Case No. H2025-002: Certificate of Appropriateness (COA) for 310 S. Fannin Street

Please place a check mark on the appropriate line below:

I am in favor of the request for the reasons listed below.

I am opposed to the request for the reasons listed below.

Name: Address:

Tex. Loc. Gov. Code, Sec. 211.006 (d) If a proposed change to a regulation or boundary is protested in accordance with this subsection, the proposed change must receive, in order to take effect, the affirmative vote of at least three-fourths of all members of the governing body. The protest must be written and signed by the owners of at least 20 percent of either: (1) the area of the lots or land covered by the proposed change; or (2) the area of the lots or land immediately adjoining the area covered by the proposed change and extending 200 feet from that area.

PLEASE SEE LOCATION MAP OF SUBJECT PROPERTY ON THE BACK OF THIS NOTICE

To whom it may concern,

My name is Mark Latham, owner of 310 S Fannin Street, and my parents Rex and Linda Latham are currently the tenants.

I have approved for them to request a fence permit from the City of Rockwall. They understand this will first need to be approved by the Historic Preservation Advisory Board before they will be able to obtain the permit.

This fence will be to divide the backyard of the home from the city parking lot and will provide them with privacy from any public vehicles parking in that area.

Sincerely,

Mark Latham 972.965.7070 Mark@CallFirehouse.com

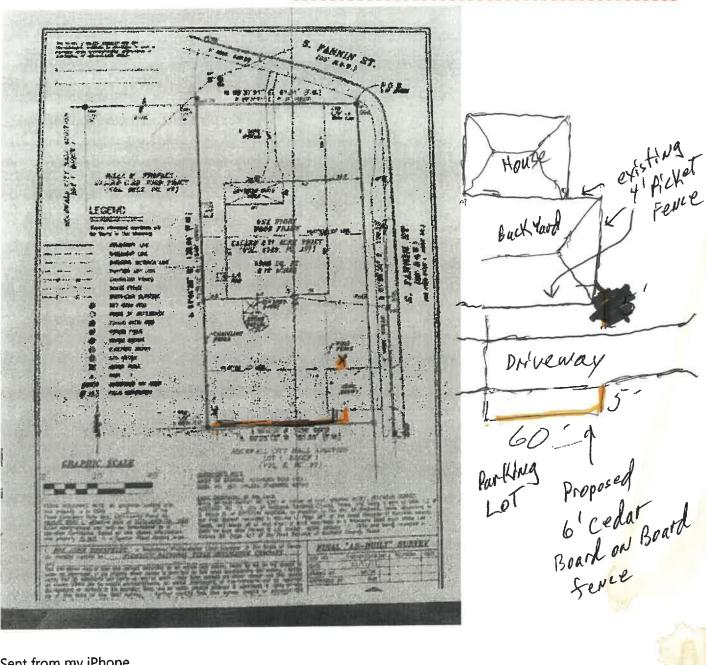
310 S. FANNEN



Plat

From Rex Latham <rklatham49@icloud.com> Date Mon 10/7/2024 3:18 PM Rex Latham <rklatham49@hotmail.com> То

Project Description 6'- CEDAR FENCE



Sent from my iPhone











CITY OF ROCKWALL

HISTORIC PRESERVATION ADVISORY BOARD CASE MEMO

PLANNING AND ZONING DEPARTMENT 385 S. GOLIAD STREET • ROCKWALL, TX 75087 PHONE: (972) 771-7745 • EMAIL: PLANNING@ROCKWALL.COM

TO:	Historic Preservation Advisory Board
DATE:	February 20, 2025
APPLICANT:	Kelli Walker
CASE NUMBER:	H2025-003; Certificate of Appropriateness (COA) for an Addition at 603 E. Rusk Street

SUMMARY

Hold a public hearing to discuss and consider a request by Kelli Walker for the approval of a <u>Certificate of Appropriateness</u> (<u>COA</u>) for an <u>Addition</u> to a <u>Low Contributing Property</u> being a 0.25-acre tract of land identified as Block 120E of the B. F. Boydston Addition, City of Rockwall, Rockwall County, Texas, situated within the Old Town Rockwall (OTR) Historic District, zoned Single-Family 7 (SF-7) District, addressed as 603 E. Rusk Street, and take any action necessary.

BACKGROUND

According to the 2017 Historic Resource Survey, the subject property is classified as a Low-Contributing Property. The 926 SF singlefamily home -- situated on the subject property at 603 E. Rusk Street -- was constructed circa 1950 with Craftsman style influences. The subject property is a part of the Old Town Rockwall (OTR) Historic District, and was annexed prior to 1900 based on the October 1900 Sanborn Maps. According to Rockwall Central Appraisal District (RCAD), there is a covered porch and an 80 SF storage building that were constructed on the subject property in 2008. The 2017 Historic Resource Survey states that the windows and doors have been replaced on the existing single-family home. There was a rear addition that is also listed; however, the date of this addition is unknown. On November 16, 2023, the Historic Preservation Advisory Board approved a Certificate of Appropriateness [Case No. H2023-019], Small Matching Grant [Case No. H2023-020], and a Building Permit Fee Waiver [Case No. H2023-021] for a 615 SF addition to the



SUBJECT PROPERTY: FEBRUARY 2025

single-family home and a 400 SF two (2) car garage. The applicant never pursued these additions. On January 31, 2025, staff received applications for a Certificate of Appropriateness (COA) [*Case No. H2025-003*], a Small Matching Grant [*Case No. H2023-004*], and a Building Permit Fee Waiver [*Case No. H2025-005*] from the property owner -- *Kelli Walker* -- for the purpose of constructing an addition to the existing single-family home and an *Accessory Structure* on the subject property.

<u>PURPOSE</u>

The applicant is requesting approval of a <u>Certificate of Appropriateness (COA)</u> for an addition to the existing single-family home and an Accessory Structure on the subject property.

ADJACENT LAND USES AND ACCESS

The subject property is located at 603 E. Rusk Street. The land uses adjacent to the subject property are as follows:

North: Directly north of the subject property are two (2) parcels of land located within the Old Town Rockwall Historic District (*i.e. 102 N. Tyler Street and 604 E. Kaufman Street*). According to the 2017 Historic Resource Survey, these properties are classified as *Medium Contributing* properties. Beyond this is E. Kaufman Street, which is identified

as a R2 (*i.e. residential, two* [2], *undivided roadway*) on the Master Thoroughfare Plan contained in the OURHometown Vision 2040 Comprehensive Plan. Beyond this are two (2) parcels of land (*i.e. 601 & 605 E. Kaufman Street*) located within the Old Town Rockwall Historic District. According to the 2017 Historic Resource Survey, these properties are classified as Non-Contributing properties.

- South: Directly south of the subject is E. Rusk Street, which is identified as a A4D (*i.e. major arterial, four [4] lane, divided roadway*) on the City's Master Thoroughfare Plan contained in the OURHometown Vision 2040 Comprehensive Plan. Beyond this are five (5) parcels of land (*i.e. 602, 604, 606, 608, 610 E. Rusk Street*) located within the Old Town Rockwall Historic District. According to the 2017 Historic Resource Survey, all of these properties are classified as *Medium Contributing* properties. South of this are four (4) parcels of land (*i.e. 601, 605, 609 E. Washington Street & 106 S. Clark Street*) located within the Old Town Historic District. Three (3) of these properties (*i.e. 601, 609 E. Washington Street & 106 S. Clark Street*) are classified as *Medium Contributing* and the remaining (*i.e. 605 E. Washington Street*) is classified as a *High Contributing* property.
- *East*: Directly east of the subject property are three (3) parcels of land (*i.e.* 605, 609 & 611 E. Rusk Street) located within the Old Town Historic District. Two (2) of these properties (*i.e.* 605 & 611 E. Rusk Street) are classified as *Low Contributing* and the remaining parcel (*i.e.* 609 E. Rusk Street) is classified as *Medium Contributing*. Beyond this is S. Clark Street, which is identified as a *Minor Collector* on the Master Thoroughfare Plan contained in the OURHometown Vision 2040 Comprehensive Plan. East of this roadway is a 1.503-acre parcel of land with a ~2,895 single-family home (*i.e.* 104 N. Clark Street) that was constructed circa 1910 situated on it. This structure is classified as *High Contributing*.
- <u>West</u>: Directly west of the subject property is a 0.1726-acre parcel of land with a ~1,744 single-family home (*i.e. 601 E. Rusk Street*) that was constructed circa 1910 situated on it. This structure is classified as *Medium Contributing*. Beyond this is N. Tyler Street, which is indicated as a R2 (*i.e. residential, two [2] lane, undivided roadway*) on the Master Thoroughfare Plan contained in the OURHometown Vision 2040 Comprehensive Plan. West of this is a 0.4590-acre parcel of land with a ~3,557 single-family home (*i.e. 507 E. Rusk Street*) that was constructed in 1920 situated on it. This structure is classified as *Medium Contributing*.



CHARACTERISTICS OF THE PROJECT

The applicant is proposing to construct 701 SF of air-conditioned space to the back of the existing single-family home. The applicant has indicated that the new exterior façades of the home will match the existing single-family home. The applicant is also proposing to add a 120 SF accessory structure in the backyard.

CONFORMANCE TO THE HISTORIC DISTRICT GUIDELINES & CITY'S CODES

According to Subsection 06.03(F), *Certificate of Appropriateness (COA) for Alteration or New Construction*, of Article 05, *District Development Standards*, of the Unified Development Code (UDC), "(t)he provisions of this ordinance [*Historic Overlay (HOV) District*] shall apply only to those properties ... which meet the following criteria: [1] either be a designed historical landmark or be wholly or partially located within a designated historic district, and [2] either be a contributing property as defined by *Subsection B* or be located within 200-feet of a contributing property." In this case, the subject property meets all of the criteria for a property that would require a Certificate of Appropriateness (COA). Specifically, it is situated wholly within the Old Town Rockwall (OTR) Historic District, and is currently designated as a *Low Contributing Property*.

Staff should note that the Historic Preservation Advisory Board (HPAB) has the ability to review the proposed exterior changes and cannot consider interior remodel work. In reviewing the applicant's request against Section 07, *Building Standards*, of Appendix D, *Historic Preservation Guidelines*, of the Unified Development Code (UDC) the following guidelines apply:

(1) Building Standards.

- (a) <u>Height.</u> According to Section 07(A), of Appendix D, *Historic Preservation Guidelines*, of the Unified Development Code (UDC), "(a)II new buildings and additions shall be constructed to a height and number of stories which are consistent and compatible with existing neighboring historic buildings or structures on the same block face." In this case, the proposed addition and the proposed garage will be lower than the existing single-family home and have a total height of 12-feet, 8-inches.
- (b) <u>Building Setback and Orientation</u>. According to Section 07(B)(1), of Appendix D, Historic Preservation Guidelines, of the Unified Development Code (UDC), "(a)II new additions, alterations, infill and new infill construction should recognize and maintain the established historic home site orientation, and side and front side setbacks within the block face, thereby being visually compatible and maintaining the established rhythm and setback spacing." Based on the applicant's building plans, the proposed addition will be in conformance with the required setbacks for a structure in a Single-Family 7 (SF-7) District.
- (c) <u>Building Facades and Materials.</u> According to Section 07(C)(6), of Appendix D, Historic Preservation Guidelines, of the Unified Development Code (UDC), "(n)ew additions, alterations and new construction should be visually compatible with neighboring historic buildings or structures." Based on the building elevations and scope of work provided by the applicant, the exterior façade of the new addition will consist of the same material that the existing single-family home is faced with.
- (d) <u>Roofs.</u> According to Section 07(M), of Appendix D, *Historic Preservations Guidelines*, of the Unified Development Code (UDC), "(r)eplacement, addition, or alteration to an existing roof should have the same overhang as the existing roof." The code goes on to say "(t)he degree and direction of roof slope or pitch should be consistent with the style and period of the historic structure." In this case, the applicant's plans show a consistent roof pitch of 5:12 throughout the proposed addition.
- (e) <u>Paint and Color.</u> According to Section 07(M), of Appendix D, *Historic Preservations Guidelines*, of the Unified Development Code (UDC), "(b)rick, stone or other naturally or historically unpainted materials should not be painted unless the material has been painted before." In this case, the existing home has been previously painted and does not require the approval of the Historic Preservation Advisory Board (HPAB); however, the applicant has indicated to staff that they intend to paint the addition the same color as the existing single-family home, to create a consistent look. Staff should note that the HPAB does not have discretion over this aspect of the case, unless, as mentioned previously, the material has not been painted before; however, the *Historic Preservation Guidelines* discourage "(f)lorescent and metallic colors."

According to Subsection 07.04, Accessory Structure Development Standards, of Article 05, District Development Standards, of the Unified Development Code (UDC), the Single-Family 7 (SF-7) District allows a total of two (2) accessory buildings each being 144 SF in size. If a property has an existing accessory building greater than 144 SF, no additional accessory buildings are permitted. In this case, there is an existing 80 SF accessory building and the proposed accessory building will be 120 SF. In addition, this section of the code goes on to state that accessory structures shall not exceed fifteen (15) feet in height. In this case, the proposed total overall height of the Accessory Structure is nine (9)-feet, eight (8)-inches and will be placed on the grass. Based on this, the proposed building meets all of the requirements for an Accessory Structure as stipulated by Article 05, District Development Standards, of the Unified Development Code (UDC).

According to Subsection 06.03(G)(5), Standards of Approval, of Article 05, District Development Standards, of the Unified Development Code (UDC), "the Historic Preservation Advisory Board (HPAB) must approve the application for a Certificate of Appropriateness if it determines that ... the application will not adversely affect the character of the site; and the proposed work is consistent with the regulations contained in this section [*i.e.*] and proposed preservation criteria ..." In this case, the applicant's addition does meet the building standards of the historic guidelines, however, with the addition of an air-conditioned space of 701 SF -- or 75% of the current historic home – the new addition will decrease the contributing status of the property. In addition, the scope of work does <u>not</u> appear to be for the purpose of <u>restoration</u> of the existing home. Due to its current Low-Contributing status, staff has added a condition of approval that the Historic Preservation Advisory Board (HBAB) remove the *Contributing* status and designate this property as *Non-Contributing*. The proposed addition of 701 SF to the *Low-Contributing* home <u>does</u> appear to impair the historical integrity of the subject property; however, it does <u>not</u> seem to negatively impact the adjacent properties. This being said, approval of a Certificate of Appropriateness (COA) is a discretionary decision for the Historic Preservation Advisory Board (HPAB).

NOTIFICATIONS

On February 3, 2025, staff mailed 28 property owner notifications to property owners and occupants within 200-feet of the subject property. At the time this report was drafted, staff had not received any notices returned regarding the applicant's request.

CONDITIONS OF APPROVAL

If the Historic Preservation Advisory Board (HPAB) chooses to approve the request for a <u>Certificate of Appropriateness (COA)</u>, staff would propose the following conditions of approval:

- (1) The subject property's designation shall be changed from a Low Contributing Property to a Non-Contributing Property.
- (2) The applicant shall be required to receive the necessary building permit(s) prior to any construction on the subject property.
- (3) Any construction resulting from the approval of this request shall conform to the requirements set forth by the Unified Development Code (UDC), the International Building Code (IBC), the Rockwall Municipal Code of Ordinances, city adopted engineering and fire codes and with all other applicable regulatory requirements administered and/or enforced by the state and federal government.

	HISTORIC PRESERVATION A BOARD APPLICATION City of Rockwall Planning and Zoning Department 385 S. Goliad Street Rockwall, Texas 75087	ADVISORY	<u>NOTE:</u> THE APP THE CITY UNTIL DIRECTOR	LY CASE NUMBER: LICATION IS NOT CC THE PLANNING DIR OF PLANNING: ATE RECEIVED: RECEIVED BY:	DNSIDERED ACCE	EPTED BY NED BELOW.
BUILDING PERMIT WAI SMALL MATCHING GR SPECIAL DISTRICTS [SELE OLD TOWN ROCKWALI PLANNED DEVELOPME	ALUATION & DESIGNATION IVER & REDUCTION PROGRAM ANT APPLICATION ECT APPLICABLEJ: L HISTORIC (OTR) DISTRICT ENT DISTRICT 50 (PD-50) FIAL NEIGHBORHOOD OVERLAY (SRO) DISTRICT		BUTING PROPERT TRIBUTING PROPE BUTING PROPERT BUTING PROPERT USE OF THE SUB.	Y RTY Y		
PROPERTY INFOR	MATION [PLEASE PRINT]					
ADDRESS	603 E Rusk Street					
SUBDIVISION	Proper 1D: 14470		LOT		BLOCK	120E
IS THE OWNER OF THE PR		APPLICANT(S) IS/ARE OTHER, SPECIF APPLICANT(S) NAM ADDRES PHON E-MA (PLEASE PRINT) NEW CONSTRUCTION DTHER, SPECIFY: BLE): BLE): SUBJECTION ADDRESS				N RMED ON SITE. RTY, HISTORY,
	ED WITH THIS APPLICATION.	STAFF RECOMMENDS	INAT PHOTOGRA		RIOR AND EXT	ERIOR OF THE
	Discription on Separate ANT STATEMENT [ORIGINAL SIGNATURES REQU					
			REPRESENTATIV			





City of Rockwall Planning & Zoning Department 385 S. Goliad Street Rockwall, Texas 75087 (P): (972) 771-7745 (W): www.rockwall.com

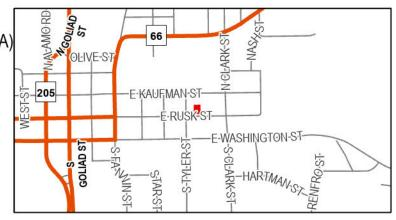
The City of Rockwall GIS maps are continually under development and therefore subject to change without notice. While we endeavor to provide timely and accurate information, we make no guarantees. The City of Rockwall makes no warranty, express or implied, including warranties of merchantability and fitness for a particular purpose. Use of the information is the sole responsibility of the user.



City of Rockwall The City of Rockwall GIS maps are continually under development and therefore subject to change without notice. While we endeavor to provide Planning & Zoning Department 385 S. Goliad Street timely and accurate information, we make no guarantees. The City of Rockwall makes no warranty, express or implied, including warranties of Rockwall, Texas 75087 merchantability and fitness for a particular purpose. Use of the information (P): (972) 771-7745 is the sole responsibility of the user. (W): www.rockwall.com **NASH ST** Feet 0 55 110 220 330 440 E INTERURBAN ST N CLARK ST E KAUFMAN ST SAN ANTONIO ST N TYLER ST E RUSK ST S SAN ANTONIO ST S CLARK ST S TYNLER ST E WASHINGTON ST Legend WADEDR Z Subject Property Notified Properties 200 Foot Buffer

Case Number:H2025-003Case Name:Certificate of Appropriateness (COA)
for a Low Contributing PropertyCase Type:HistoricZoning:Single-Family 7 (SF-7) District
603 E. Rusk Street

Date Saved: 1/31/2025 For Questions on this Case Call: (972) 771-7745



WIMPEE JOE AND BEAU WIMPEE 1800 DALTON RD ROCKWALL, TX 75087

BIRKENBACK JOSSEPH M & OLGA M 506 E RUSK ST ROCKWALL, TX 75087

> RASHELL NICOLE & JAKE 603 E RUSK ST ROCKWALL, TX 75087

GREEN JAMES KEITH II & HOLLY NICOLE 605 E WASHINGTON STREET ROCKWALL, TX 75087

> WEBB RODNEY D AND FRAN W 507 E RUSK ST ROCKWALL, TX 75087

> > HARPER VICKI DAWSON 605 E KAUFMAN ST ROCKWALL, TX 75087

HORNER ANDREA J 604 E. RUSK ST ROCKWALL, TX 75087

QUINTON BILLY & AUTUMN 102 N TYLER ST ROCKWALL, TX 75087

> RESIDENT 602 E RUSK ROCKWALL, TX 75087

RESIDENT 505 E KAUFMAN ROCKWALL, TX 75087 SMILEY KAREN APRIL INDEPENDENT ADMINISTRATOR - ESTATE OF ROBERT THOMAS WIKTORCH P.O. BOX 3061 WARMINSTER, PA 18974

> CLARK JENNIFER A 610 E KAUFMAN ST ROCKWALL, TX 75087

ROCKWALL COMMUNITY PLAYHOUSE 609 E RUSK ST ROCKWALL, TX 75087

ROCKWALL COMMUNITY PLAYHOUSE 609 E RUSK ST ROCKWALL, TX 75087

> HARPER VICKI DAWSON 605 E KAUFMAN ST ROCKWALL, TX 75087

WILLIAMS JERRY LANE 608 E RUSK ST ROCKWALL, TX 75087

VANILLA BEAN PROPERTIES SERIES 9 LLC 2 MANOR COURT HEATH, TX 75032

> RESIDENT 601 E WASHINGTON ROCKWALL, TX 75087

> RESIDENT 102 S CLARK ST ROCKWALL, TX 75087

RESIDENT

601 E KAUFMAN ST

ROCKWALL, TX 75087

RESIDENT 601 E RUSK ST ROCKWALL, TX 75087

HARPER LYDIA 1200 CLEVELAND STREET APT 327 DENTON, TX 76201

SMITH GREGORY P & MARILYN 610 E RUSK ST ROCKWALL, TX 75087

QUINTON BILLY & AUTUMN 102 N TYLER ST ROCKWALL, TX 75087

GLASS JERRY 301 MEADOWDALE DR

ROCKWALL, TX 75087

REEVES ASHLEY ELLEN & DANIEL GARRET 609 EAST WASHINGTON STREET

ROCKWALL, TX 75087

GALVAN CARMAN 604 E KAUFMAN ST ROCKWALL, TX 75087

DUTT JOHN RICHARD JR ETUX

505 E WASHINGTON ST

ROCKWALL, TX 75087

HARPER VICKI DAWSON

VANILLA BE/ 2 H

neath, 1x /3032

WILLIAMS JERRY LANE

PUBLIC NOTICE

Property Owner and/or Resident of the City of Rockwall:

You are hereby notified that the Historic Preservation Advisory Board will consider the following application:

Case No. H2025-003: Certificate of Appropriateness (COA) for 603 E. Rusk Street

Hold a public hearing to discuss and consider a request by Kelli Walker for the approval of a <u>Certificate of Appropriateness (COA)</u> for an Addition to a Low Contributing Property being a 0.25-acre tract of land identified as Block 120E of the B. F. Boydston Addition, City of Rockwall, Rockwall County, Texas, situated within the Old Town Rockwall (OTR) Historic District, zoned Single-Family 7 (SF-7) District, addressed as 603 E. Rusk Street, and take any action necessary.

For the purpose of considering the effects of such a request, the Historic Preservation Advisory Board will hold a public hearing on <u>Thursday, February 20, 2025 at</u> 6:00 PM. This hearing will be held in the City Council Chambers at City Hall, 385 S. Goliad Street.

As an interested property owner, you are invited to attend these meetings. If you prefer to express your thoughts in writing please return the form to:

Bethany Ross Rockwall Planning and Zoning Dept. 385 S. Goliad Street Rockwall, TX 75087

You may also email your comments to the Planning Department at planning@rockwall.com. If you choose to email the Planning Department please include your name and address for identification purposes.

Your comments must be received by <u>Thursday, February 20, 2025 at 4:00 PM</u> to ensure they are included in the information provided to the Historic Preservation Advisory Board.

Sincerely,

Ryan Miller, AICP Director of Planning & Zoning

- - PLEASE RETURN THE BELOW FORM

Case No. H2025-003: Certificate of Appropriateness (COA) for 603 E. Rusk Street

Please place a check mark on the appropriate line below:

I am in favor of the request for the reasons listed below.

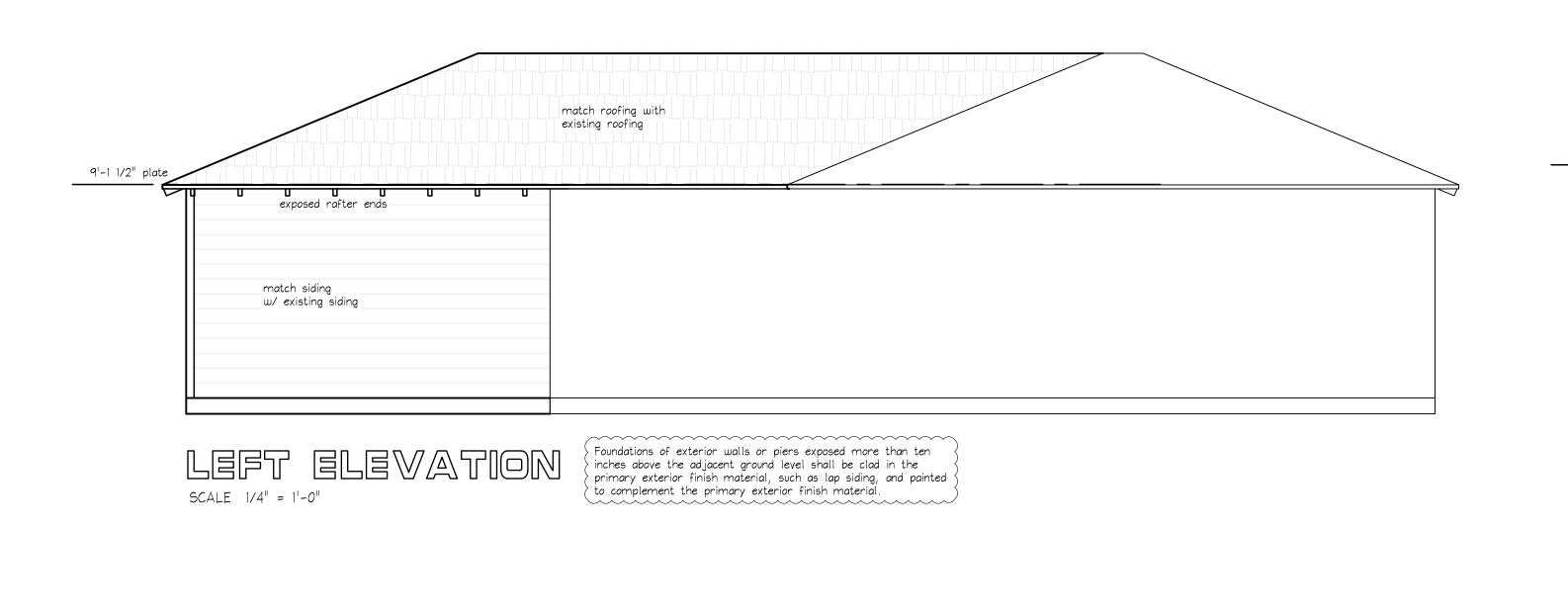
I am opposed to the request for the reasons listed below.

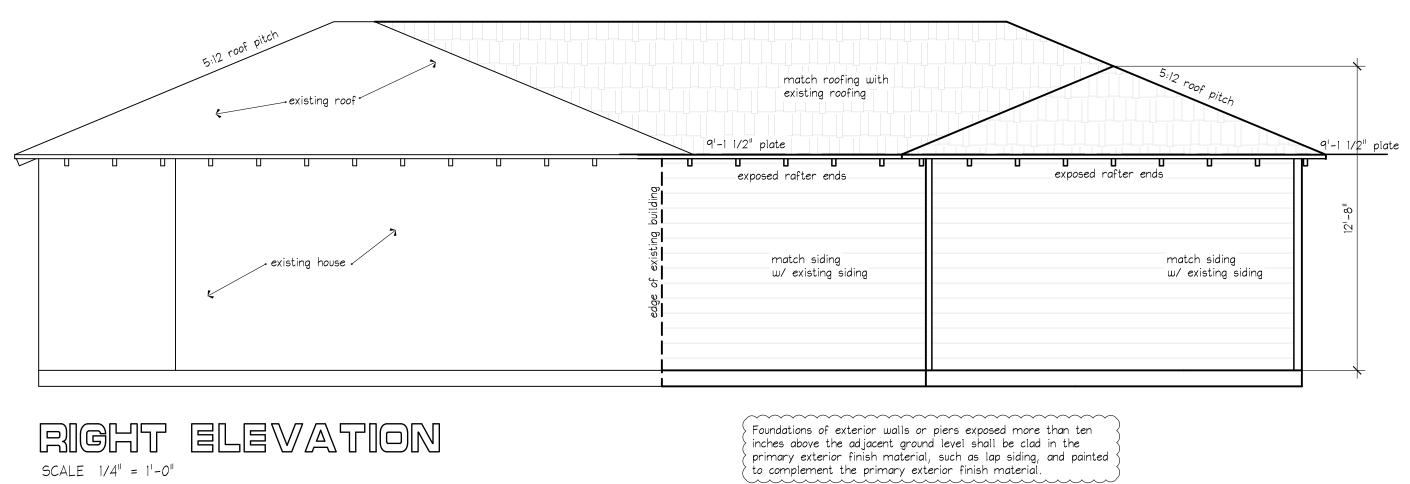
Name:

Address:

Tex. Loc. Gov. Code, Sec. 211.006 (d) If a proposed change to a regulation or boundary is protested in accordance with this subsection, the proposed change must receive, in order to take effect, the affirmative vote of at least three-fourths of all members of the governing body. The protest must be written and signed by the owners of at least 20 percent of either: (1) the area of the lots or land covered by the proposed change; or (2) the area of the lots or land immediately adjoining the area covered by the proposed change and extending 200 feet from that area.

PLEASE SEE LOCATION MAP OF SUBJECT PROPERTY ON THE BACK OF THIS NOTICE











Х Q-2966457 - Kelli Wa... 🕰 📫



Kelli Walker 603 E Rusk Street Rockwall TX 75087 Q-2966457







Wall D



Wall C

Base Details/Permit Details

Wall A

Building Size & Style

Premier Pro Tall Ranch - 10' wide by 12' long Paint Selection Base: No Paint, Trim: No Paint Roof Selection Charcoal Dimensional Premium Shingle Drip Edge White Is a permit required for this job? Yes, Engineering fees still apply Who is pulling the permit? Customer

Optional Details

Doors

Full-Lite Residential Door (3' x 6'8") (Left Hand Outswing),

Windows

2 4'x3' Insulated Horizontal Sliding Window

Wall B

Transoms

3 Ea Transom Window (29"x8") Walls

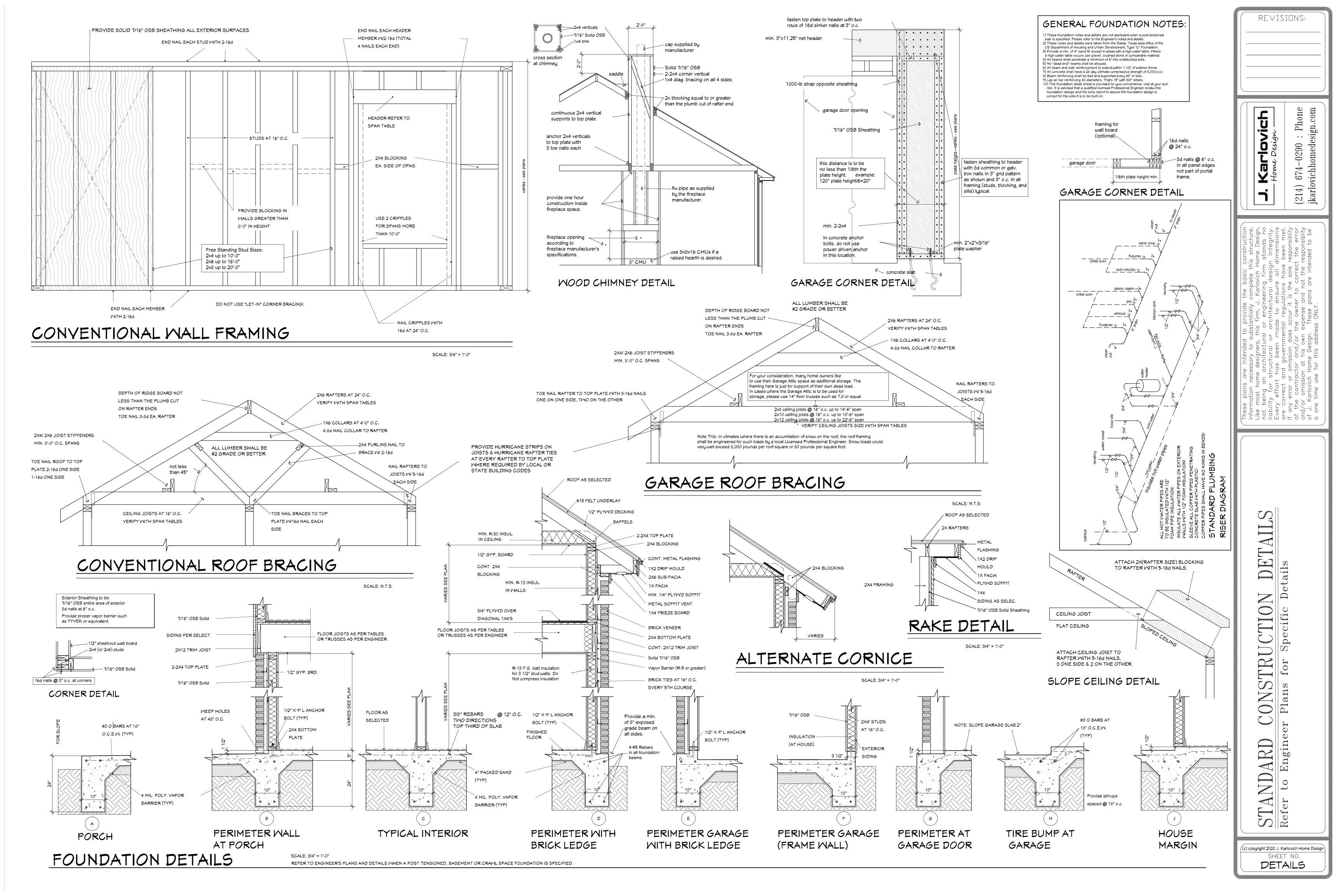
359 Sq Ft House Wrap

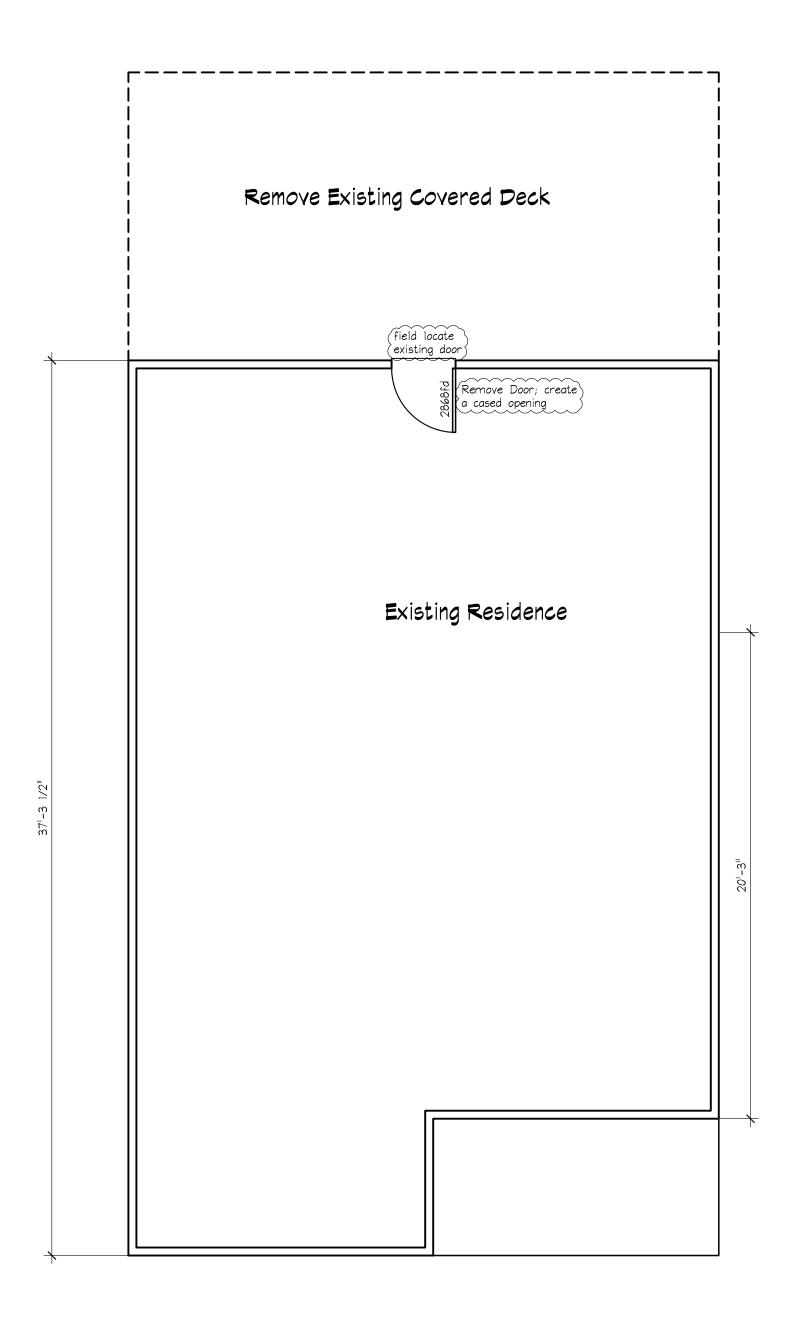
Jobsite/Installer Details

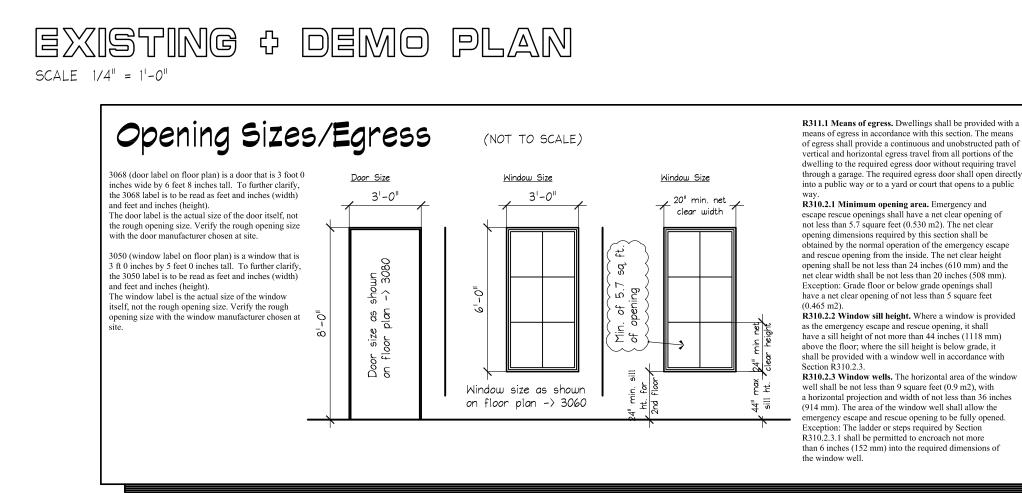
Do you plan to insulate this building after **Tuff Shed installs it?** Yes Is there a power outlet within 100 feet of installation location? Yes The building location must be level to properly install the building. How level is the install location? Within 4" of level Will there be 18" of unobstructed workspace around the perimeter of all four walls? Yes Can the installers park their pickup truck & trailer within approximately 200' of your installation site? Yes Substrate Shed will be installed on? Grass

Date:

0



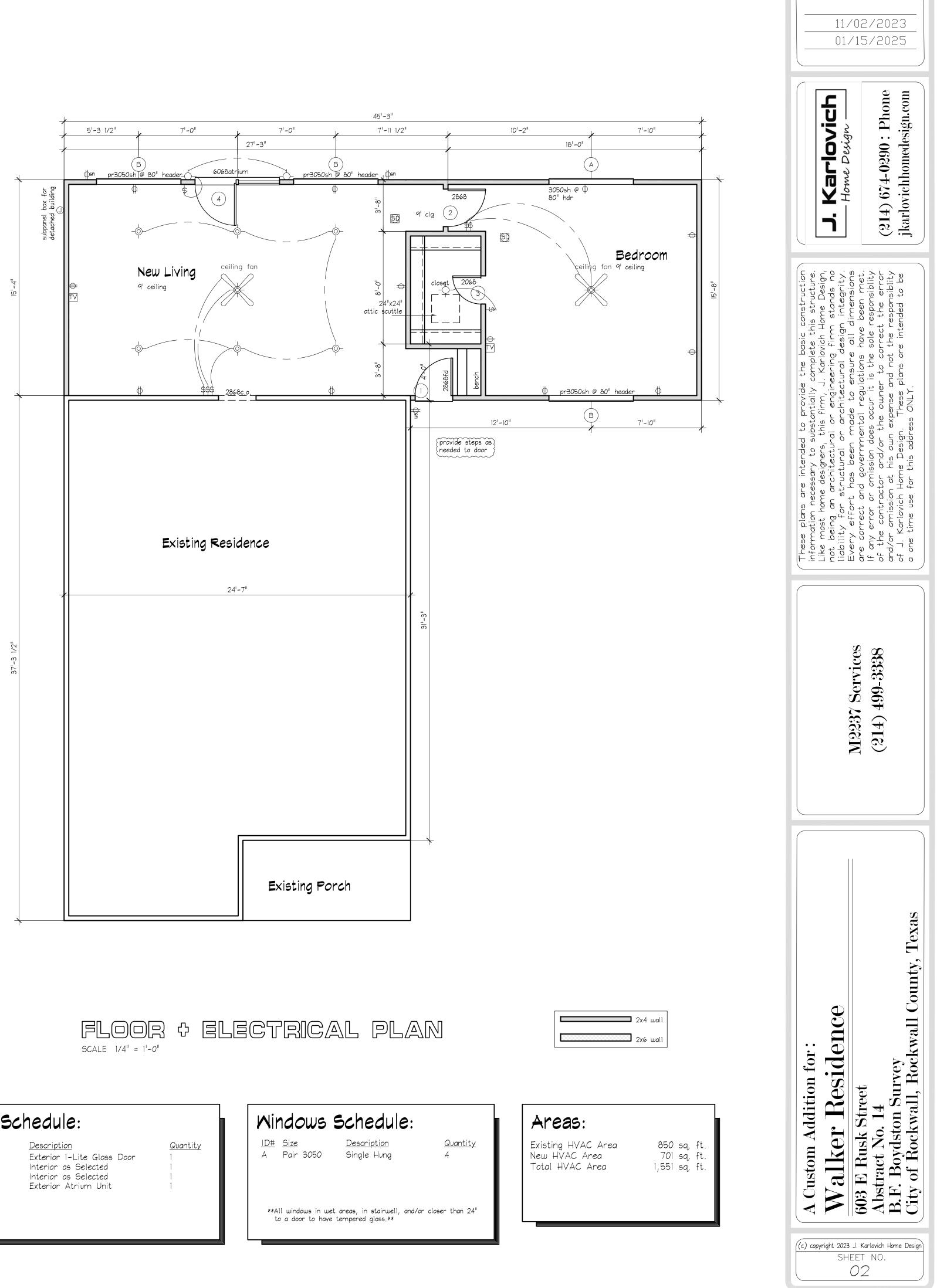




1/15/2025 9:10:22 PM, ARCH D, 0.25:12 For Construction Use

ELE	ectrical legend
	Surface/Ceiling Mount
Ø	Recessed Eyeball Mount
+O	Ground-up Landscape Flood
- -	Wall Mounted
	6" LED Recessed Can Light
-¢-	6" Vapor Recessed Can Light
	Single Flourescent Strip
\$	Double Flood w/ Motion Sensor (exterior)
	LED Fluorescent Lighting
\bigcirc	Exhaust Fan (minimum 90 cfm)
ht	Ceiling Heater
0	Carbon Monoxide Detector
٩	Sub Panel
ы	Intercomm System
	Telephone Jack
	Bundled Cable (2 RG6 Coax, 2 CAT6, 2 Fiber)
\otimes	Network (CAT6 Only) Speaker (16/4 Speaker Wiring)
) E	Smoke and Carbon Monoxide Detector
<u>¢</u>	Duplex Outlet (125 volt)
	Appliance Outlet (240 volt)
∯GFI	GFI Outlet (UL Approved)
ø	Ceiling Outlet (125 volt)
Ð	Floor Outlet (pre-wire before pouring foundation)
\$	Single Light Switch
\$3	Three Way Light Switch
\$ DIM	Light Swith with Dimmer Control
\times	Ceiling Fan (provide proper ceiling brace)
	Electrical Breaker Box (refer to electrician for size)
Notes:	
1. All e	electrical work shall be done in accordance with
	nal Electric Code, Latest Edition ide a J-Box below counter for dishwasher, ice
	nine, compactor and range.
	ide waterproof covers on all exterior outlets and
	nd fault interrupter receptacles in all wet and rior locations.
	ixtures shall be UL Approved.
	ide "button" at entry doors and door chimes. Sy water heater and HVAC electrical requirements
prior	to construction.
	y all outlet, switch, fixture, television and telephone ions with owner prior to construction.
	ide light fixtures and outlets in attic as per owners
instr	uctions.
9. Verif	y all light fixtures and plug type and location with

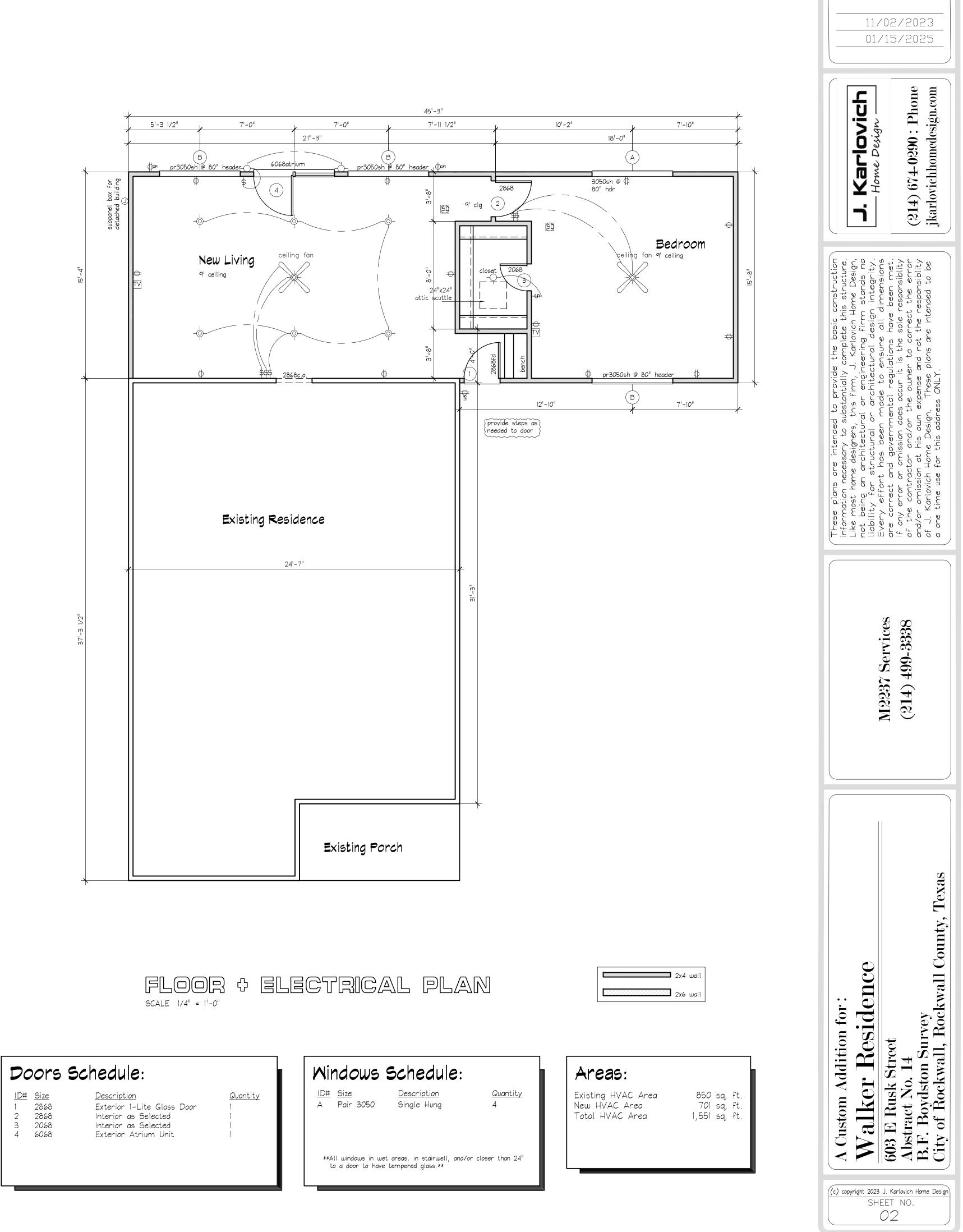
ping typ owner prior to installation. 10. Center all light fixtures in each room.

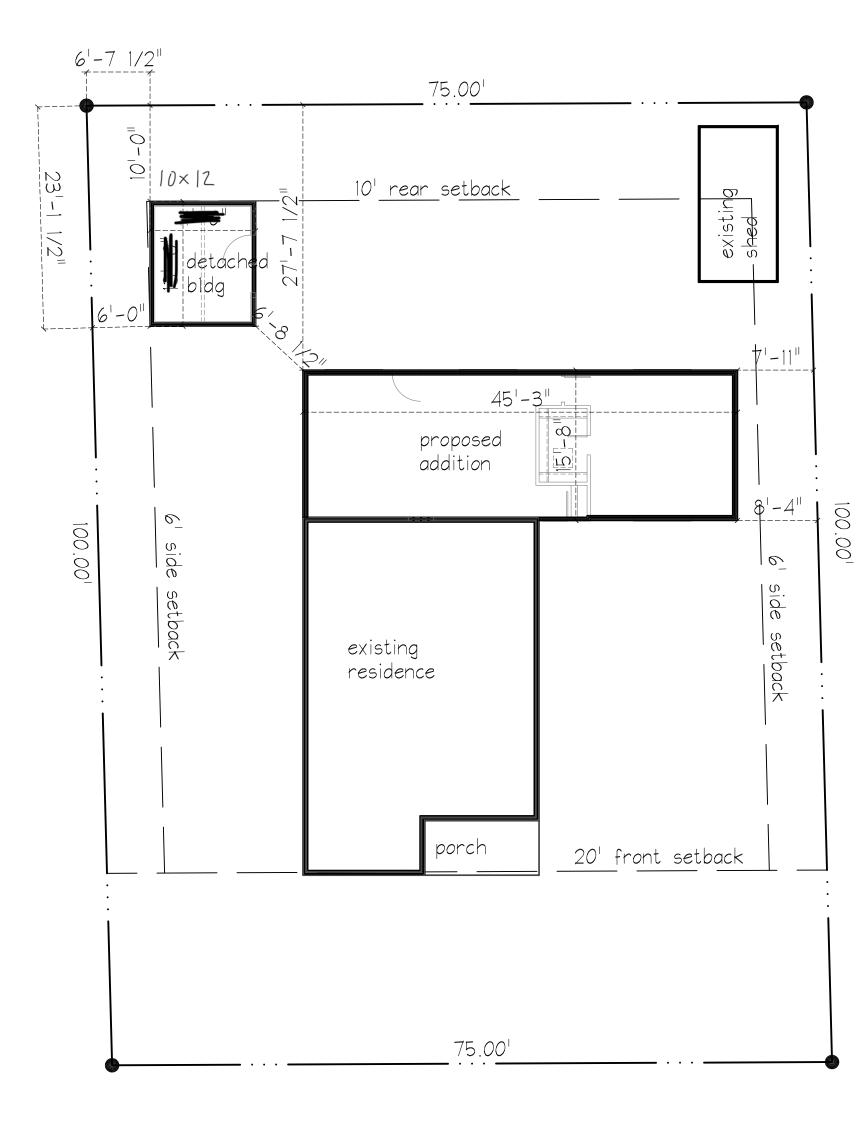


REVISIONS:

R311.1 Means of egress. Dwellings shall be provided with a R310.2.3.1 Ladder and steps. Window wells with a means of egress in accordance with this section. The means of egress shall provide a continuous and unobstructed path of vertical and horizontal egress travel from all portions of the dwelling to the required egress door without requiring travel through a garage. The required egress door shall open directly required to comply with Sections R311.7 and R311.8. into a public way or to a yard or court that opens to a public Ladders or rungs shall have an inside width of not less than 12 inches (305 mm), shall project not less than 3 inches (76 mm) from the wall and shall be spaced not more than 18 inches (457 mm) on center vertically for the full height of the window well. **R312.2 Window fall protection.** Window fall protection shall be provided in accordance with Sections R312.2.1 and R312.2.2. R312.2.1 Window sills. In dwelling units, where the top of the sill of an operable window opening is located less than 24 inches (610 mm) above the finished floor and greater than 72 inches (1829 mm) above the finished grade or other surface below on the exterior of the building, the operable window shall comply with one of the following: 1. Operable windows with openings that will not allow a 4-inch-diameter (102 mm) sphere to pass through the opening where the opening is in its largest opened position.2. Operable windows that are provided with window fall R310.2.3 Window wells. The horizontal area of the window prevention devices that comply with ASTM F 2090.

3. Operable windows that are provided with window opening control devices that comply with Section R312.2.2 R312.2.2 Window opening control devices. Window opening control devices shall comply with ASTM F 2090. The window opening control device, after operation to release the control device allowing the window to fully open, shall not reduce the net clear opening area of the window unit to less than the area required by Section R310.2.1.





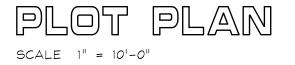


Notes:

- 2. All dimensions are from face of stud to face of stud unless otherwise noted.
- 4. All framing shall be done in accordance with IBC latest edition.
- 6. Exterior sheathing shall be $\frac{5}{8}$ OSB.
- 9. Provide $\frac{1}{2}$ "moisture resistant" gypsum board at all wet locations. 10. All finishes to be chosen and verified by owner.
- 11. Contractor shall field verify all cabinet dimensions before fabrication.
- 13. Provide $\frac{1}{2}$ cement board for tile backer.
- 14. Provide min. 4 gang 2x4 studs at glue-lam bearing.
- 15. All work shall be in accordance with National Plumbing Code, Latest Edition.
- 17. Verify all column type, size, and material with owner prior to construction.
- 20. All bath and toilet area walls shall have water resistant gypsum boards.
- 21. All plumbing walls shall be 2x6.

MAS	TER REVISION INDEX	
SHEET #	DESCRIPTION	SCALE
I	PLOT PLAN	"= 0'-0"
2	DEMO PLAN & REMODEL PLAN W/ ELECTRICAL	/4"= '-0"
3	FOUNDATION LAYOUT & ROOF PLAN	/4"= '-0"
4	FRONT, REAR, LEFT, & RIGHT ELEVATION	/4"= '-0"
5	DETACHED BUILDING CONSTRUCTION PLANS	/4"= '-0"
6	STANDARD DETAILS	N.T.S.





1. Do not scale drawings, follow dimensions only. All structural information shown for reference purposes only. Contractor shall have licensed structural engineer review and design all structural elements such as all framing walls, beams, connections, headers, joists and rafters.

3. Window sizes indicated on plans are noted by approximate rough openings size. Verify window sizes and "owner furnish windows" with owner prior to construction. Refer to plans and exterior elevations for window types.

5. Spread studs at tub ends to accommodate plumbing and provide blocking, top and bottom, at shower to secure plumbing.

7. All interior walls shall be covered with 🖞 gypsum board with metal corner reinforcing. Drywall finish should include taping over joints, applying joint compound and sanding the compound for a smooth finish. Verify with owner the level of drywall texturing. 8. All walls and ceilings in garage and garage storage areas to have 🖁 Type-X gypsum board with 1-hour fire rating. All exterior doors in garage and attic access to be metal or solid core with a 20 minute fire rating.

12. All millwork to be chosen and verified by owner. Contractor shall submit "shop drawings" at owners request.

16. Contractor shall provide HVAC "duct layout" for approval prior to fabrication. For coordination with fixtures and diffuser location.

18. Prefabricated fireplace construction shall meet or exceed all applicable codes regarding use of fire separations, clearances, etc. It is the contractor's responsibility to ensure that all items and construction meet or exceed code. Overall flue height shall be coordinated to match height shown on plans and shall not exceed the top of chimney chase as constructed. All fireplace chase walls shall be insulated inside and outside. Provide horizontal "draft stops" at each floor level by packing 6" (R19) insulation between 2x4 joists. 19. Provide combustion air vents with screen and back damper for fireplaces, wood stoves and any appliance with an open flame.

22. Bedroom windows shall have a minimum net clear opening of 5.7 square feet, a minimum net clear openable width of 20", a minimum net clear openable height of 24", and have a maximum finish sill height of 42" from finished floor. All glass located within 18" of floor, 24" of a door or located within 60" of floor at bath tubs, whirlpools, showers, saunas, steam rooms, or hot tubs shall be tempered. 23. Attic HVAC units shall be located within 20' of its service opening. Return air grills shall not be located within 10' of a gas fired appliance. 24. All exposed insulation shall have a flame spread rating of less than 25 and a smoke density rating of less than 450.

APPLICABLE CODES

2021 INTERNATIONAL FIRE CODE
2021 INTERNATIONAL BUILDING CODE
2021 INTERNATIONAL PLUMBING CODE
2020 NATIONAL ELECTRICAL CODE
2021 INTERNATIONAL RESIDENTIAL CODE
2021 INTERNATIONAL ENERGY CONSERVATION CODE
2021 INTERNATIONAL FUEL & GAS CODE
2021 INTERNATIONAL GREEN CONSTRUCTION CODE

These plans are intended to provide the basic construction information necessary to substantially complete this structure. Like most home designers, this firm, J. Karlovich Home Design, not being an architectural or engineering firm stands no liability for structural or architectural design integrity. Every effort has been made to ensure all dimensions are correct and governmental regulations have been met. If any error or omission does occur it is the sole responsibility of the contractor and/or the owner to correct the error and/or omission at his own expense and not the responsibility of J. Karlovich Home Design. These plans are intended to be j. Karlovichhomedesign. Come and sole the plane intended to be j. Karlovichhomedesign. Come and sole the error of the contractor and/or the owner to correct the error of the contractor and/or the owner to correct the error of the time use for this address ONLY.	
These plans are intended to provide the basic construction information necessary to substantially complete this structure. Like most home designers, this firm, J. Karlovich Home Design, not being an architectural or engineering firm stands no liability for structural or architectural design integrity. Every effort has been made to ensure all dimensions are correct and governmental regulations have been met. If any error or omission does occur it is the sole responsibility of the contractor and/or the owner to correct the error and/or omission at his own expense and not the responsibility of J. Karlovich Home Design. These plans are intended to be a one time use for this address ONLY.	vices 3338
	M2237 Services (214) 499-3338

1/15/2025 9:12:03 PM, ARCH D, 0.25:12, For Construction Use

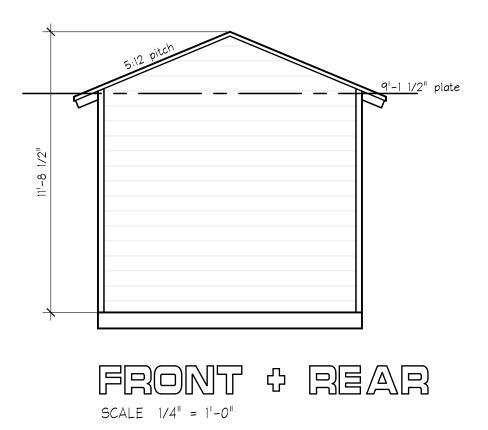
ELE	CTRICAL LEGEND
	Surface/Ceiling Mount Recessed Eyeball Mount Ground-up Landscape Flood Wall Mounted 6" LED Recessed Can Light 6" Vapor Recessed Can Light Single Flourescent Strip Double Flood w/ Motion Sensor (exterior) LED Fluorescent Lighting Exhaust Fan (minimum 90 cfm) Ceiling Heater Carbon Monoxide Detector Sub Panel Intercomm System Telephone Jack Bundled Cable (2 RG6 Coax, 2 CAT6, 2 Fiber) Network (CAT6 Only) Speaker (16/4 Speaker Wiring) Smoke and Carbon Monoxide Detector Duplex Outlet (125 volt) Appliance Outlet (240 volt) GFI Outlet (UL Approved) Ceiling Outlet (125 volt) Floor Outlet (pre-wire before pouring foundation) Single Light Switch Three Way Light Switch Light Swith with Dimmer Control Ceiling Fan (provide proper ceiling brace) Electrical Breaker Box (refer to electrician for siz
 Natior Provia groun exter All fi Provia Provia Verify prior Verify locatia Provia instru Verify owner 	lectrical work shall be done in accordance with nal Electric Code, Latest Edition de a J-Box below counter for dishwasher, ice ine, compactor and range. de waterproof covers on all exterior outlets and d fault interrupter receptacles in all wet and ior locations. xtures shall be UL Approved. de "button" at entry doors and door chimes. y water heater and HVAC electrical requirements to construction. y all outlet, switch, fixture, television and telephone ons with owner prior to construction. de light fixtures and outlets in attic as per owners ctions. y all light fixtures and plug type and location with prior to installation. rr all light fixtures in each room.

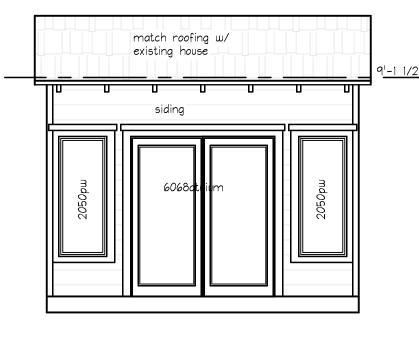
Roofing Notes:

- All roof rafters shall be 2x6's @ 24" o.c. unless otherwise noted.
 All ridges and valleys shall be 2x8's unless noted otherwise.
- 3. Purlins shall be placed to reduce rafter spans to 11'-4'' or less. Rafters, ridges, and valleys over 9'-6" spans shall be #2 S.Y. Pine or equal. Spans 9'-6" or less may be #3 S.Y. Pine.
- 5. Furr down 2x6 rafters with 2x2's in all areas of sloped ceilings. Attach with 3-1/2" screws @ 6" o.c.
- 6. Beam and purlin loads shall be distributed to walls or double ceiling joists by T columns of 2-2x6's.

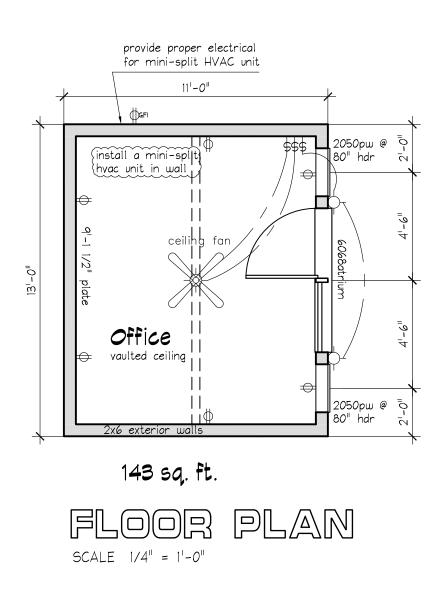
- Collar ties shall be placed @ 48" o.c. max at ridges.
 Struts shall be 2-2x4's at an angle greater than 46 degrees.
 All ceiling joists to be 2x6's @ 24" o.c. unless otherwise noted.
 Ceiling joists span for #2 S.Y. Pine or equal shall not exceed the following: 10.a. 2x6 11'-0" @ 24" o.c.

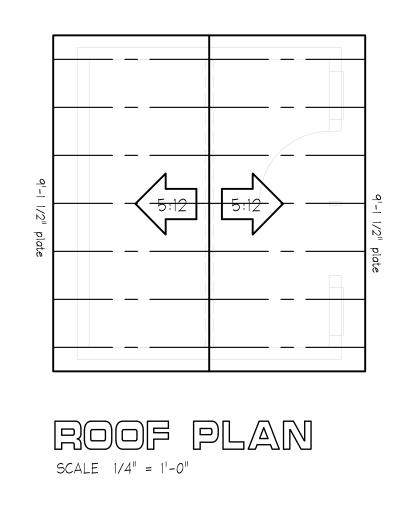
- 10.6. 2x8 11-0 @ 24 0.c. 10.6. 2x8 14'-2" @ 24" o.c. 10.c. 2x10 17'0" @ 24" o.c., 20'-9" @ 16" o.c. 11. Ceiling joists span for #3 S.Y. Pine or equal shall not exceed the following: 11.a. 2x6 8'-6" @ 24" o.c.
- 11.b. 2x8 10'-10" @ 24" o.c.
- 11.c. 2x10 21'-10" @ 24" o.c., 15'-8" @ 16" o.c. 12. Vent stacks shall be placed on roof planes not visible from street. All vent stacks and
- roof vents that are visible from street shall be painted to match roofing material. 13. Provide gutters around entire house. Gutter and downspouts to be installed according to
- owner preference. Splash blocks shall be installed at all downspouts. 14. Roofing material to be selected by owner.
- 15. Final roof material to be installed on 30 lbs felt on $\frac{5}{8}$ OSB plywood.

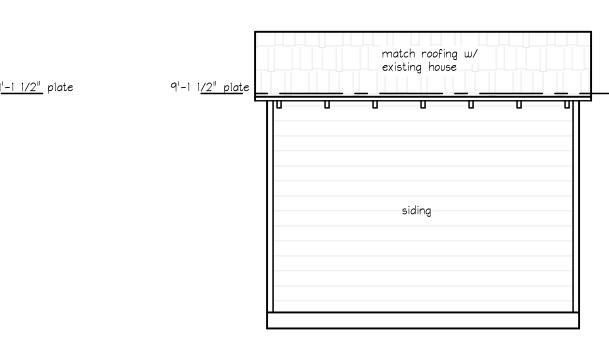




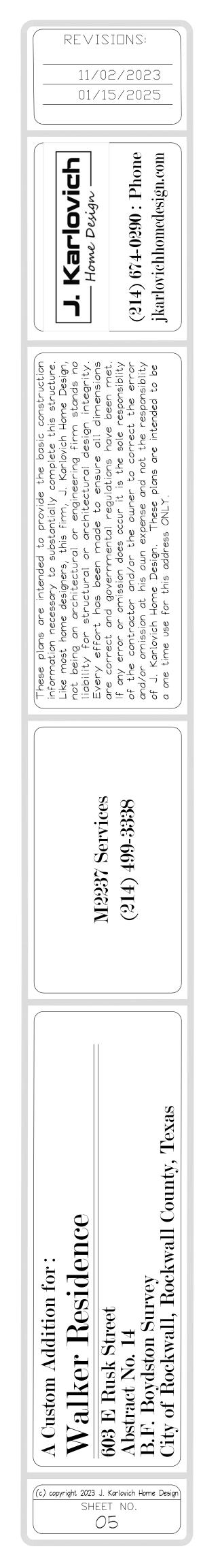
RIGHT SCALE 1/4'' = 1'-0''




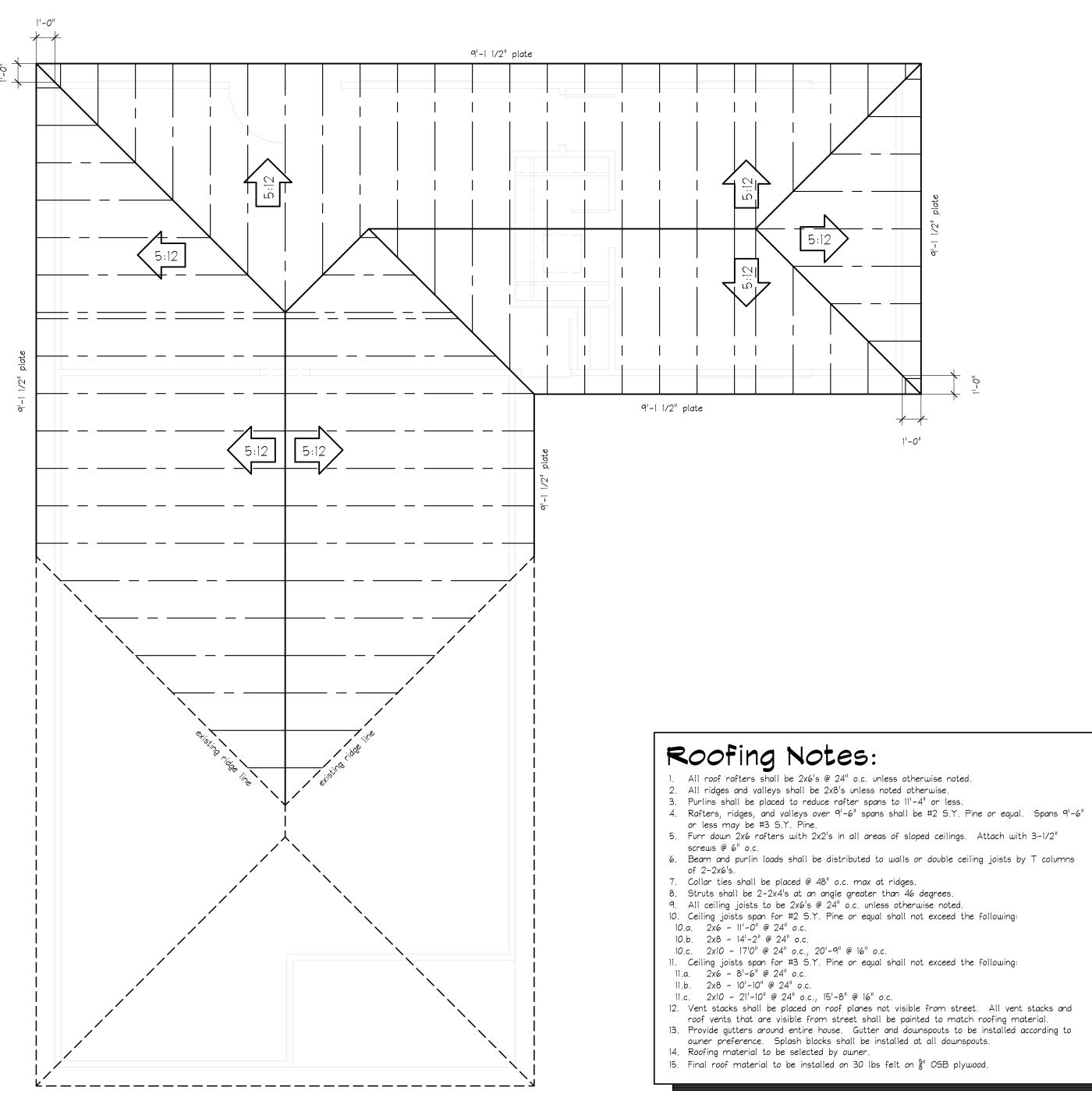




LEFT SCALE 1/4'' = 1'-0''



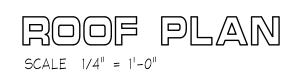


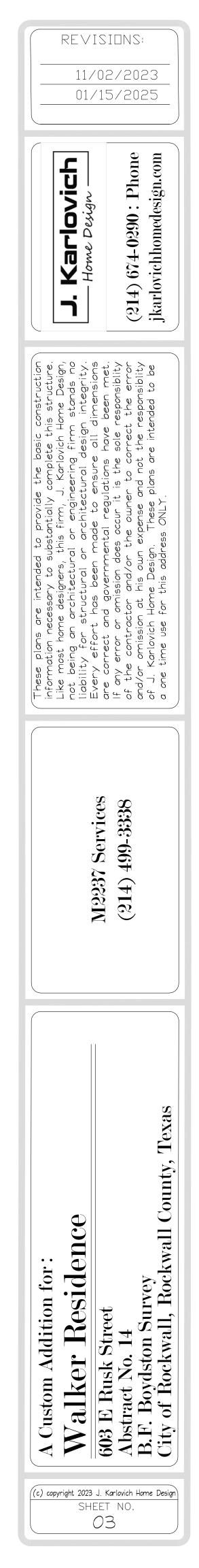


F	Roofing Notes:
1.	All roof rafters shall be 2x6's @ 24" o.c. unless otherwise note
2.	All ridges and valleys shall be 2x8's unless noted otherwise.
З.	Purlins shall be placed to reduce rafter spans to $11'-4"$ or less.
4	Rafters ridges and valleys over $9^{1}-6^{11}$ spans shall be #2 S Y

- 6. Beam and purlin loads shall be distributed to walls or double ceiling joists by T columns

- 12. Vent stacks shall be placed on roof planes not visible from street. All vent stacks and






Project Description:

We are requesting approval for an addition to our primary residence that will improve its functionality while maintaining its original character. Our proposed project includes:

- A 701-square-foot addition, which will add a living room and a bedroom to the home. Our current home currently lacks a dedicated living room space. With this addition, the home will also become a three-bedroom residence that will better fit our family. The total square footage of the home will increase to 1551 square feet.
- A 10x12 detached home office, intended for remote work. This space will serve solely as a private workspace, with no in-person client visits or business-related foot traffic.

We will ensure the front exterior integrates with the existing home by using matching siding, windows, and roofing materials.









CITY OF ROCKWALL

HISTORIC PRESERVATION ADVISORY BOARD CASE MEMO

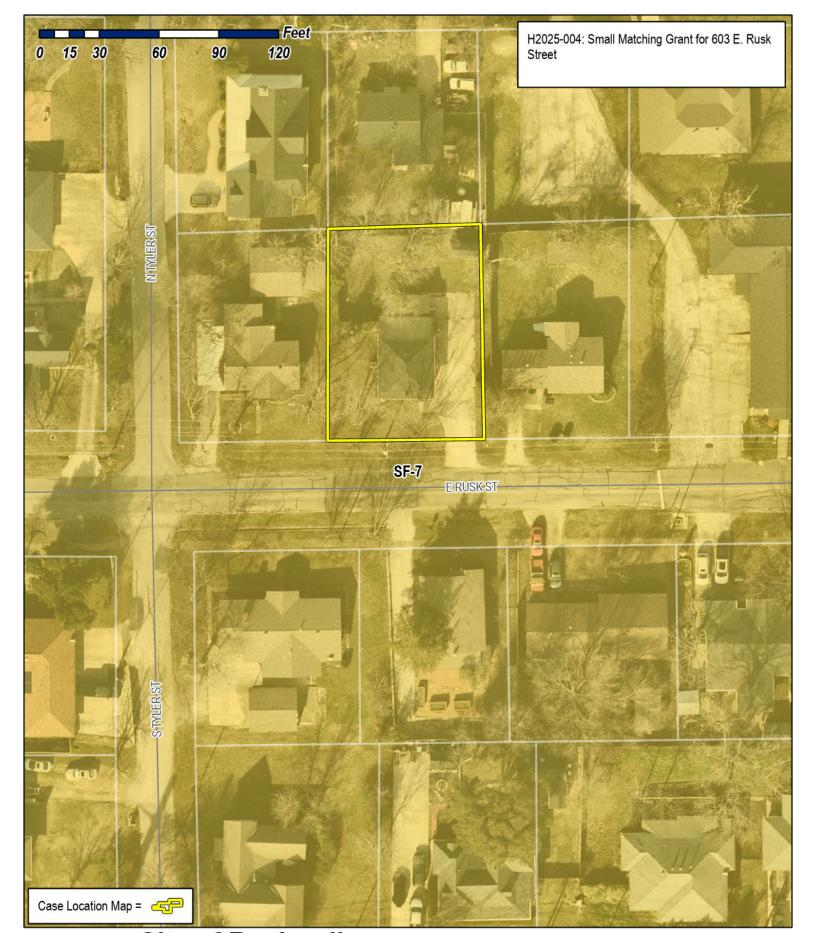
PLANNING AND ZONING DEPARTMENT 385 S. GOLIAD STREET • ROCKWALL, TX 75087 PHONE: (972) 771-7745 • EMAIL: PLANNING@ROCKWALL.COM

TO:	Historic Preservation Advisory Board
DATE:	February 20, 2025
APPLICANT:	Kelli Walker
CASE NUMBER:	H2025-004; Small Matching Grant for 603 E. Rusk Street

On January 31, 2025, staff received applications for a Certificate of Appropriateness (COA) [*Case No. H2025-003*], a Small Matching Grant [*Case No. H2023-004*], and a Building Permit Fee Waiver [*Case No. H2025-005*] from the property owner -- *Kelli Walker* -- for the purpose of constructing an addition to the existing single-family home on the subject property. The subject property is located at 603 E. Rusk Street and is designated as a *Low-Contributing Property*. According to Section 08, *Small Matching Grants*, of Article 11, *Development Applications and Review Procedures*, of the Unified Development Code (UDC), (t)he Small Matching Grants Program was established for eligible properties located within the City's Historic Districts for the purpose of encouraging small improvement and beautification projects." This section of the code goes on to state that, residential properties located within the Old Town Rockwall (OTR) Historic District or the Southside Residential Neighborhood Overlay (SRO) District that are *Contributing (i.e. High, Medium, or Low Contributing*) shall be eligible for a total grant amount up to \$1,000.00."

The subject property is located within the Old Town Rockwall (OTR) District and is classified as a *Low-Contributing Property*. The applicant's purpose is to expand the existing historical structure by 75.70% (*i.e.* 926 SF Home + 701 SF Addition = 1,627 SF), which has the potential to change the contributing nature of this property. In addition, the scope of work does <u>not</u> appear to be for the purpose of <u>restoration</u> of the existing home. The property's current *Low-Contributing* designation does make this project eligible for matching funds; however, as recommended in the Certificate of Appropriateness (COA) case memo, staff is recommending that the designation of the property be changed from *Low-Contributing* to *Non-Contributing*. If approved, this would change the total eligible matching grant amount from a maximum of \$1,000.00 to \$500.00. The total valuation of the project provided by the applicant is \$110,000.00, which makes this project eligible for the maximum amount if the Historic Preservation Advisory Board (HPAB) determines that the project is for beautification purposes in conformance with the Small Matching Grant program. The approved of this request and the amount granted to the applicant is a discretionary decision for the Historic Preservation Advisory Board (HPAB). As of October 1, 2024, the Historic Preservation Advisory Board (HPAB) has not received applications for or approved any *Small Matching Grants* for FY2025. Should this request be approved, the *Small Matching Grants Fund* would be reduced by the amount granted by the board.

	HISTORIC PRESERVATION ADVISORY BOARD APPLICATION City of Rockwall Planning and Zoning Department 385 S. Goliad Street Rockwall, Texas 75087			STAFF USE ONLY CASE NUMBER: MOTE: THE APPLICATION IS NOT CONSIDERED ACCEPTED BY THE CITY UNTIL THE PLANNING DIRECTOR HAS SIGNED BELOW. DIRECTOR OF PLANNING: DATE RECEIVED: RECEIVED BY:				
APPLICATION: IP CERTIFICATE OF APPROPRIATENESS (COA) ID LOCAL LANDMARK EVALUATION & DESIGNATION ID LOCAL LANDMARK EVALUATION & DESIGNATION ID SUILDING PERMIT WAIVER & REDUCTION PROGRAM ID SMALL MATCHING GRANT APPLICATION SPECIAL DISTRICTS [SELECT APPLICABLE]: ID ODUD TOWN ROCKWALL HISTORIC (OTR) DISTRICT ID PLANNED DEVELOPMENT DISTRICT 50 (PD-50) ID SOUTHSIDE RESIDENTIAL NEIGHBORHOOD OVERLAY (SRO) DISTRICT ID DOWNTOWN (DT) DISTRICT								
PROPERTY INFOR	MATION [PLEASE PRINT]							
ADDRESS	603 E Rusk Street							
SUBDIVISION	Proper 1D: 14470		LOT		BLOCK	120E		
IS THE OWNER OF THE PR		APPLICANT(S) IS/ARE OTHER, SPECIF APPLICANT(S) NAM ADDRES PHON E-MA (PLEASE PRINT) NEW CONSTRUCTION DTHER, SPECIFY: BLE): BLE): SUBJECTION ADDRESS				N RMED ON SITE. RTY, HISTORY,		
	ED WITH THIS APPLICATION.	STAFF RECOMMENDS	INAT PHOTOGRA			ERIOR OF THE		
	Discription on Separate ANT STATEMENT [ORIGINAL SIGNATURES REQU							
			REPRESENTATIV					





City of Rockwall Planning & Zoning Department 385 S. Goliad Street Rockwall, Texas 75087 (P): (972) 771-7745 (W): www.rockwall.com

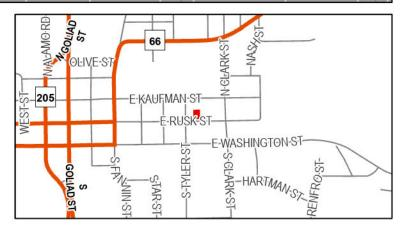
The City of Rockwall GIS maps are continually under development and therefore subject to change without notice. While we endeavor to provide timely and accurate information, we make no guarantees. The City of Rockwall makes no warranty, express or implied, including warranties of merchantability and fitness for a particular purpose. Use of the information is the sole responsibility of the user.



City of Rockwall The City of Rockwall GIS maps are continually under development and therefore subject to change without notice. While we endeavor to provide Planning & Zoning Department 385 S. Goliad Street timely and accurate information, we make no guarantees. The City of Rockwall makes no warranty, express or implied, including warranties of Rockwall, Texas 75087 merchantability and fitness for a particular purpose. Use of the information (P): (972) 771-7745 is the sole responsibility of the user. (W): www.rockwall.com NASH ST Feet 110 220 330 440 0 55 E INTERURBAN ST N GLARK ST E KAUFMAN ST SANIANTONIO ST N TYLER ST E RUSK ST S SAN ANTONIO ST S CLARK ST S TYLER ST E WASHINGTON ST Legend WADEDR Z Subject Property 200 Foot Buffer **Notified Properties**

Case Number:H2025-004Case Name:Small Matching Grant for a Low
Contributing PropertyCase Type:HistoricZoning:Single-Family 7 (SF-7) District
603 E. Rusk street

Date Saved: 1/31/2025 For Questions on this Case Call: (972) 771-7745



WIMPEE JOE AND BEAU WIMPEE 1800 DALTON RD ROCKWALL, TX 75087

BIRKENBACK JOSSEPH M & OLGA M 506 E RUSK ST ROCKWALL, TX 75087

> RASHELL NICOLE & JAKE 603 E RUSK ST ROCKWALL, TX 75087

GREEN JAMES KEITH II & HOLLY NICOLE 605 E WASHINGTON STREET ROCKWALL, TX 75087

> WEBB RODNEY D AND FRAN W 507 E RUSK ST ROCKWALL, TX 75087

> > HARPER VICKI DAWSON 605 E KAUFMAN ST ROCKWALL, TX 75087

HORNER ANDREA J 604 E. RUSK ST ROCKWALL, TX 75087

QUINTON BILLY & AUTUMN 102 N TYLER ST ROCKWALL, TX 75087

> RESIDENT 602 E RUSK ROCKWALL, TX 75087

RESIDENT 505 E KAUFMAN ROCKWALL, TX 75087 SMILEY KAREN APRIL INDEPENDENT ADMINISTRATOR - ESTATE OF ROBERT THOMAS WIKTORCH P.O. BOX 3061 WARMINSTER, PA 18974

> CLARK JENNIFER A 610 E KAUFMAN ST ROCKWALL, TX 75087

ROCKWALL COMMUNITY PLAYHOUSE 609 E RUSK ST ROCKWALL, TX 75087

ROCKWALL COMMUNITY PLAYHOUSE 609 E RUSK ST ROCKWALL, TX 75087

> HARPER VICKI DAWSON 605 E KAUFMAN ST ROCKWALL, TX 75087

WILLIAMS JERRY LANE 608 E RUSK ST ROCKWALL, TX 75087

VANILLA BEAN PROPERTIES SERIES 9 LLC 2 MANOR COURT HEATH, TX 75032

> RESIDENT 601 E WASHINGTON ROCKWALL, TX 75087

> RESIDENT 102 S CLARK ST ROCKWALL, TX 75087

RESIDENT

601 E KAUFMAN ST

ROCKWALL, TX 75087

RESIDENT 601 E RUSK ST ROCKWALL, TX 75087

HARPER LYDIA 1200 CLEVELAND STREET APT 327 DENTON, TX 76201

SMITH GREGORY P & MARILYN 610 E RUSK ST ROCKWALL, TX 75087

QUINTON BILLY & AUTUMN 102 N TYLER ST ROCKWALL, TX 75087

GLASS JERRY 301 MEADOWDALE DR

ROCKWALL, TX 75087

REEVES ASHLEY ELLEN & DANIEL GARRET 609 EAST WASHINGTON STREET

ROCKWALL, TX 75087

GALVAN CARMAN 604 E KAUFMAN ST ROCKWALL, TX 75087

DUTT JOHN RICHARD JR ETUX

505 E WASHINGTON ST

ROCKWALL, TX 75087

HARPER VICKI DAWSON

VANILLA BE/ 2 H

neath, 1x /3032

WILLIAMS JERRY LANE

PUBLIC NOTICE PLANNING AND ZONNING DEPARTMENT PHONE: (972) 771-7745

Property Owner and/or Resident of the City of Rockwall:

You are hereby notified that the Historic Preservation Advisory Board will consider the following application:

Case No. H2025-004: Small Matching Grant for 603 E. Rusk Street

Hold a public hearing to discuss and consider a request by Kelli Walker for the approval of a Small Matching Grant for an Addition to a Low Contributing Property being a 0.25-acre tract of land identified as Block 120E of the B. F. Boydston Addition, City of Rockwall, Rockwall County, Texas, situated within the Old Town Rockwall (OTR) Historic District, zoned Single-Family 7 (SF-7) District, addressed as 603 E. Rusk Street, and take any action necessary.

For the purpose of considering the effects of such a request, the Historic Preservation Advisory Board will hold a public hearing on Thursday, February 20, 2025 at 6:00 PM. This hearing will be held in the City Council Chambers at City Hall, 385 S. Goliad Street.

As an interested property owner, you are invited to attend these meetings. If you prefer to express your thoughts in writing please return the form to:

Bethany Ross Rockwall Planning and Zoning Dept. 385 S. Goliad Street Rockwall, TX 75087

You may also email your comments to the Planning Department at planning@rockwall.com. If you choose to email the Planning Department please include your name and address for identification purposes.

Your comments must be received by Thursday, February 20, 2025 at 4:00 PM to ensure they are included in the information provided to the Historic Preservation Advisory Board.

Sincerely,

Ryan Miller, AICP Director of Planning & Zoning

PLEASE RETURN THE BELOW FORM

Case No. H2025-004: Small Matching Grant for 603 E. Rusk Street

Please place a check mark on the appropriate line below:

I am in favor of the request for the reasons listed below.

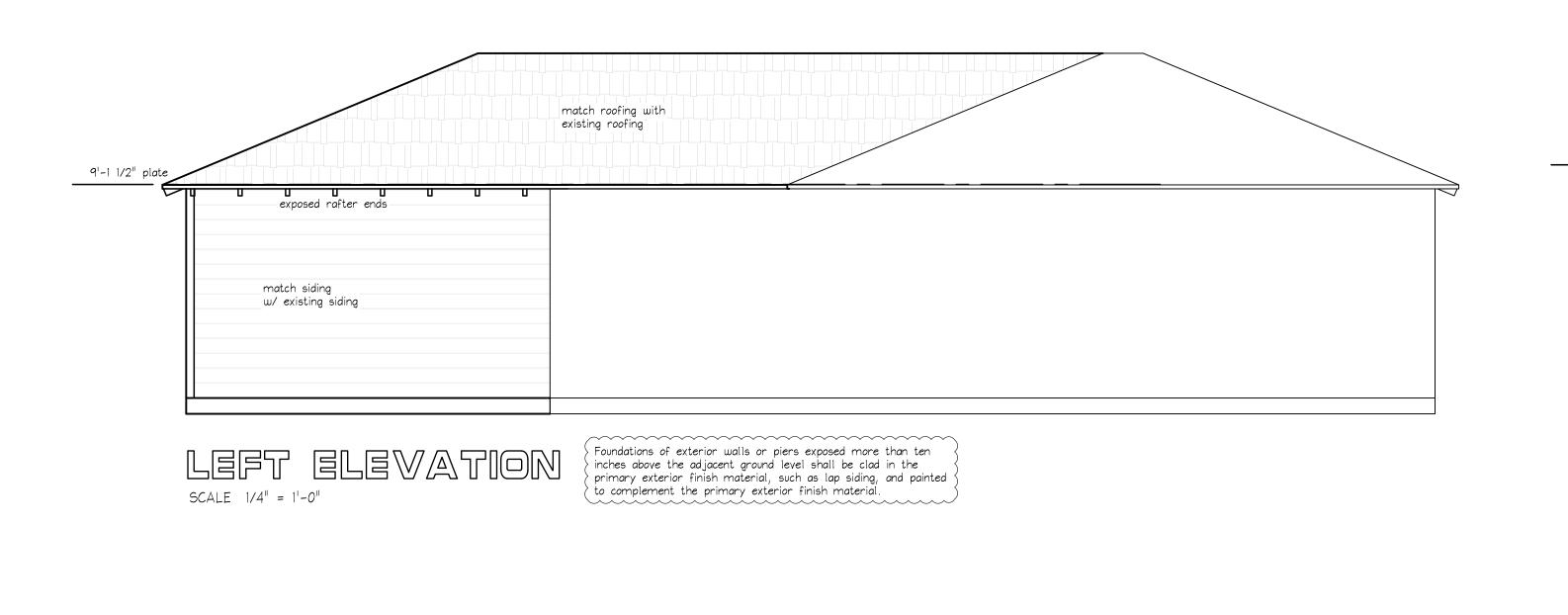
I am opposed to the request for the reasons listed below.

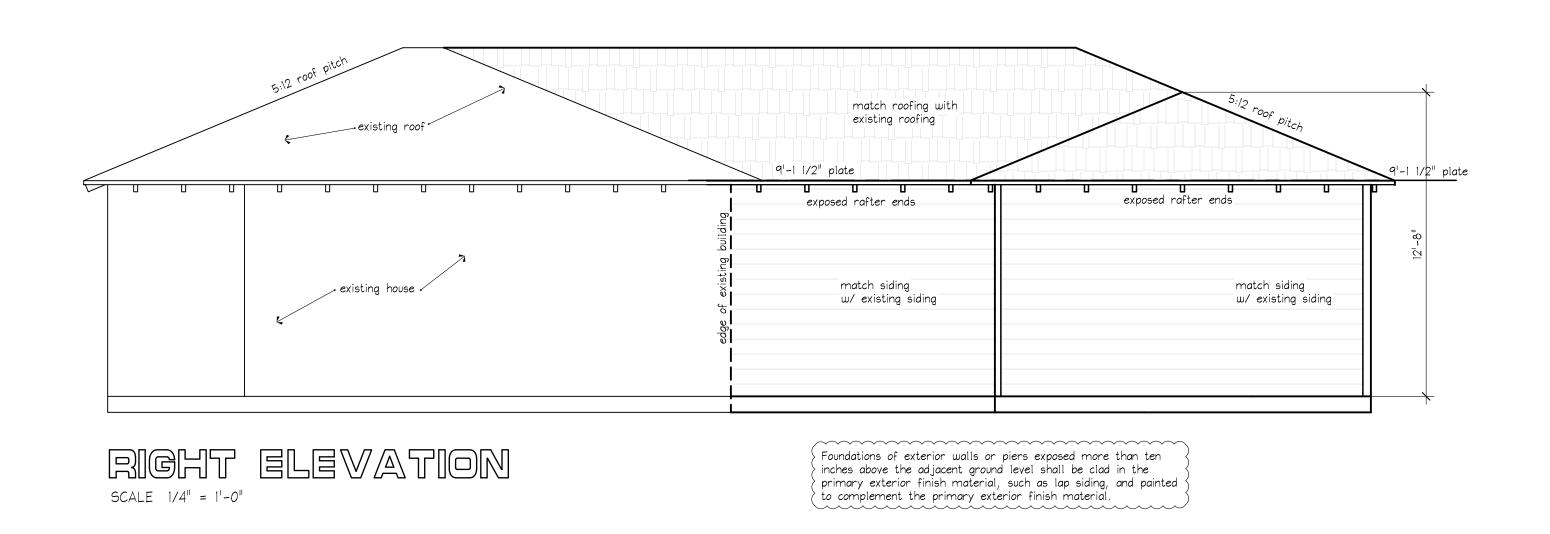
Name:

Address:

Tex. Loc. Gov. Code, Sec. 211.006 (d) If a proposed change to a regulation or boundary is protested in accordance with this subsection, the proposed change must receive, in order to take effect, the affirmative vote of at least three-fourths of all members of the governing body. The protest must be written and signed by the owners of at least 20 percent of either: (1) the area of the lots or land covered by the proposed change; or (2) the area of the lots or land immediately adjoining the area covered by the proposed change and extending 200 feet from that area.


PLEASE SEE LOCATION MAP OF SUBJECT PROPERTY ON THE BACK OF THIS NOTICE


















1/15/2025 9:10:22 PM, ARCH D, 0.25:12 For Construction Use

ELE	ectrical legend				
	Surface/Ceiling Mount				
Ø	Recessed Eyeball Mount				
+O	Ground-up Landscape Flood				
- -	Wall Mounted				
-ф-	6" LED Recessed Can Light				
-¢-	6" Vapor Recessed Can Light				
	Single Flourescent Strip				
\checkmark	Double Flood w/ Motion Sensor (exterior)				
	LED Fluorescent Lighting				
\bigcirc	Exhaust Fan (minimum 90 cfm)				
ht	Ceiling Heater				
0	Carbon Monoxide Detector				
٩	Sub Panel				
ы	Intercomm System				
	Telephone Jack				
	Bundled Cable (2 RG6 Coax, 2 CAT6, 2 Fiber)				
\otimes	Network (CAT6 Only) Speaker (16/4 Speaker Wiring)				
) E	Smoke and Carbon Monoxide Detector				
<u>¢</u>	Duplex Outlet (125 volt)				
	Appliance Outlet (240 volt)				
∯GFI	GFI Outlet (UL Approved)				
ø	Ceiling Outlet (125 volt)				
Ð	Floor Outlet (pre-wire before pouring foundation)				
\$	Single Light Switch				
\$3	Three Way Light Switch				
\$ DIM	Light Swith with Dimmer Control				
\times	Ceiling Fan (provide proper ceiling brace)				
	Electrical Breaker Box (refer to electrician for size)				
Notes:					
1. All e	electrical work shall be done in accordance with				
	nal Electric Code, Latest Edition ide a J-Box below counter for dishwasher, ice				
	nine, compactor and range.				
	ide waterproof covers on all exterior outlets and				
ground fault interrupter receptacles in all wet and exterior locations.					
	ixtures shall be UL Approved.				
	ide "button" at entry doors and door chimes. Sy water heater and HVAC electrical requirements				
prior	to construction.				
	by all outlet, switch, fixture, television and telephone				
locations with owner prior to construction. 8. Provide light fixtures and outlets in attic as per owners					
instructions.					
9. Verif	y all light fixtures and plug type and location with				


ping typ owner prior to installation. 10. Center all light fixtures in each room.

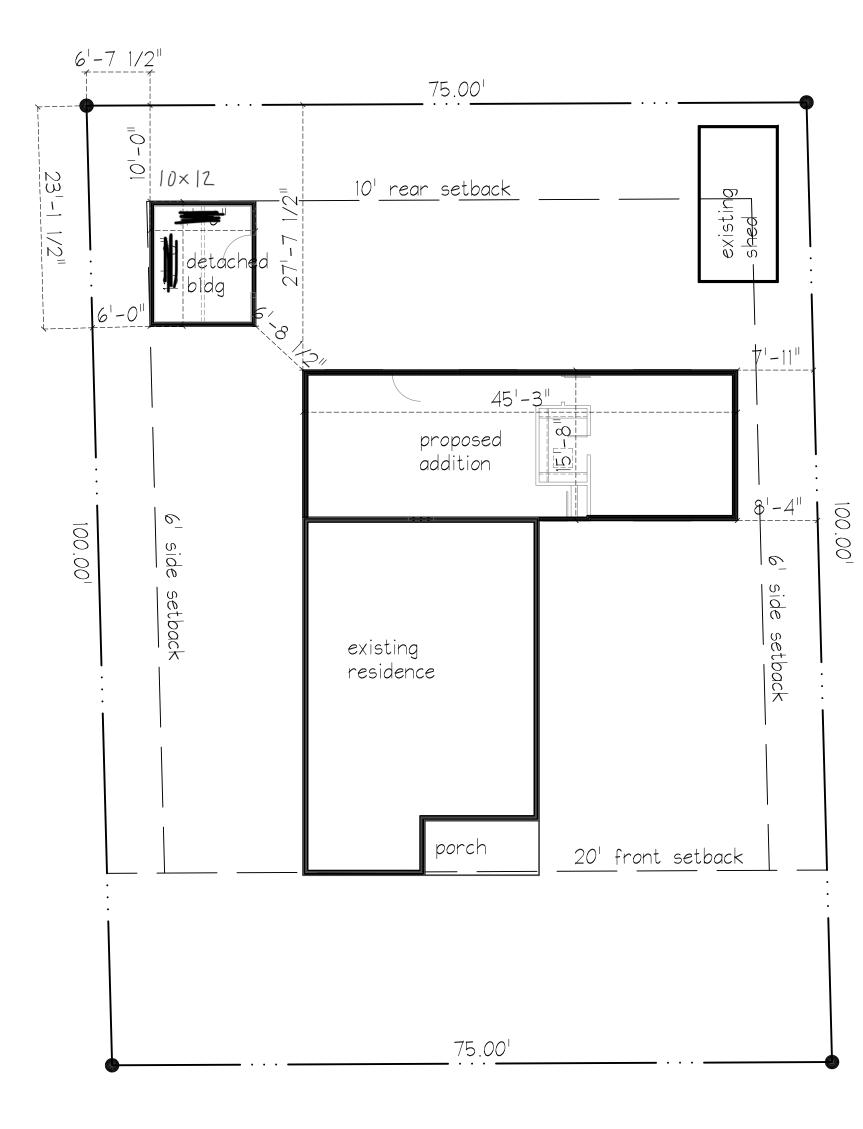


REVISIONS:

R311.1 Means of egress. Dwellings shall be provided with a R310.2.3.1 Ladder and steps. Window wells with a means of egress in accordance with this section. The means of egress shall provide a continuous and unobstructed path of vertical and horizontal egress travel from all portions of the dwelling to the required egress door without requiring travel through a garage. The required egress door shall open directly required to comply with Sections R311.7 and R311.8. into a public way or to a yard or court that opens to a public Ladders or rungs shall have an inside width of not less than 12 inches (305 mm), shall project not less than 3 inches (76 mm) from the wall and shall be spaced not more than 18 inches (457 mm) on center vertically for the full height of the window well. **R312.2 Window fall protection.** Window fall protection shall be provided in accordance with Sections R312.2.1 and R312.2.2. R312.2.1 Window sills. In dwelling units, where the top of the sill of an operable window opening is located less than 24 inches (610 mm) above the finished floor and greater than 72 inches (1829 mm) above the finished grade or other surface below on the exterior of the building, the operable window shall comply with one of the following: 1. Operable windows with openings that will not allow a 4-inch-diameter (102 mm) sphere to pass through the opening where the opening is in its largest opened position.2. Operable windows that are provided with window fall R310.2.3 Window wells. The horizontal area of the window prevention devices that comply with ASTM F 2090.

3. Operable windows that are provided with window opening control devices that comply with Section R312.2.2 R312.2.2 Window opening control devices. Window opening control devices shall comply with ASTM F 2090. The window opening control device, after operation to release the control device allowing the window to fully open, shall not reduce the net clear opening area of the window unit to less than the area required by Section R310.2.1.








Notes:

- 2. All dimensions are from face of stud to face of stud unless otherwise noted.
- 4. All framing shall be done in accordance with IBC latest edition.
- 6. Exterior sheathing shall be $\frac{5}{8}$ OSB.
- 9. Provide $\frac{1}{2}$ "moisture resistant" gypsum board at all wet locations. 10. All finishes to be chosen and verified by owner.
- 11. Contractor shall field verify all cabinet dimensions before fabrication.
- 13. Provide $\frac{1}{2}$ cement board for tile backer.
- 14. Provide min. 4 gang 2x4 studs at glue-lam bearing.
- 15. All work shall be in accordance with National Plumbing Code, Latest Edition.
- 17. Verify all column type, size, and material with owner prior to construction.
- 20. All bath and toilet area walls shall have water resistant gypsum boards.
- 21. All plumbing walls shall be 2x6.

MASTER REVISION INDEX			
SHEET #	DESCRIPTION	SCALE	
I	PLOT PLAN	"= 0'-0"	
2	DEMO PLAN & REMODEL PLAN W/ ELECTRICAL	/4"= '-0"	
3	FOUNDATION LAYOUT & ROOF PLAN	/4"= '-0"	
4	FRONT, REAR, LEFT, & RIGHT ELEVATION	/4"= '-0"	
5	DETACHED BUILDING CONSTRUCTION PLANS	/4"= '-0"	
6	STANDARD DETAILS	N.T.S.	





1. Do not scale drawings, follow dimensions only. All structural information shown for reference purposes only. Contractor shall have licensed structural engineer review and design all structural elements such as all framing walls, beams, connections, headers, joists and rafters.

3. Window sizes indicated on plans are noted by approximate rough openings size. Verify window sizes and "owner furnish windows" with owner prior to construction. Refer to plans and exterior elevations for window types.

5. Spread studs at tub ends to accommodate plumbing and provide blocking, top and bottom, at shower to secure plumbing.

7. All interior walls shall be covered with 🖞 gypsum board with metal corner reinforcing. Drywall finish should include taping over joints, applying joint compound and sanding the compound for a smooth finish. Verify with owner the level of drywall texturing. 8. All walls and ceilings in garage and garage storage areas to have 🖁 Type-X gypsum board with 1-hour fire rating. All exterior doors in garage and attic access to be metal or solid core with a 20 minute fire rating.

12. All millwork to be chosen and verified by owner. Contractor shall submit "shop drawings" at owners request.

16. Contractor shall provide HVAC "duct layout" for approval prior to fabrication. For coordination with fixtures and diffuser location.

18. Prefabricated fireplace construction shall meet or exceed all applicable codes regarding use of fire separations, clearances, etc. It is the contractor's responsibility to ensure that all items and construction meet or exceed code. Overall flue height shall be coordinated to match height shown on plans and shall not exceed the top of chimney chase as constructed. All fireplace chase walls shall be insulated inside and outside. Provide horizontal "draft stops" at each floor level by packing 6" (R19) insulation between 2x4 joists. 19. Provide combustion air vents with screen and back damper for fireplaces, wood stoves and any appliance with an open flame.

22. Bedroom windows shall have a minimum net clear opening of 5.7 square feet, a minimum net clear openable width of 20", a minimum net clear openable height of 24", and have a maximum finish sill height of 42" from finished floor. All glass located within 18" of floor, 24" of a door or located within 60" of floor at bath tubs, whirlpools, showers, saunas, steam rooms, or hot tubs shall be tempered. 23. Attic HVAC units shall be located within 20' of its service opening. Return air grills shall not be located within 10' of a gas fired appliance. 24. All exposed insulation shall have a flame spread rating of less than 25 and a smoke density rating of less than 450.

APPLICABLE CODES

2021 INTERNATIONAL FIRE CODE
2021 INTERNATIONAL BUILDING CODE
2021 INTERNATIONAL PLUMBING CODE
2020 NATIONAL ELECTRICAL CODE
2021 INTERNATIONAL RESIDENTIAL CODE
2021 INTERNATIONAL ENERGY CONSERVATION CODE
2021 INTERNATIONAL FUEL & GAS CODE
2021 INTERNATIONAL GREEN CONSTRUCTION CODE

 These plans are intended to provide the basic construction information necessary to substantially complete this structure. Like most home designers, this firm, J. Karlovich Home Design, not being an architectural or engineering firm stands no indentity for structural or architectural design integrity. Every refrort has been made to ensure all dimensions are correct and governmental regulations have been met. If any error or amission does occur it is the sole responsibility of the contractor and/or the new necessary to some design. These plans are intended to be just are to this address ONLY. (214) 499-3338 (214) 499-3338 (214) 409-3338 (214) 409-3338 (214) 409-3338 (214) 409-3338 (214) 409-3338 (214) 409-3338 (214) 674-0290 : Phone design. These plans are intended to be just and a sole time use for this address ONLY.
M2237 Services (214) 499-3338

1/15/2025 9:12:03 PM, ARCH D, 0.25:12, For Construction Use

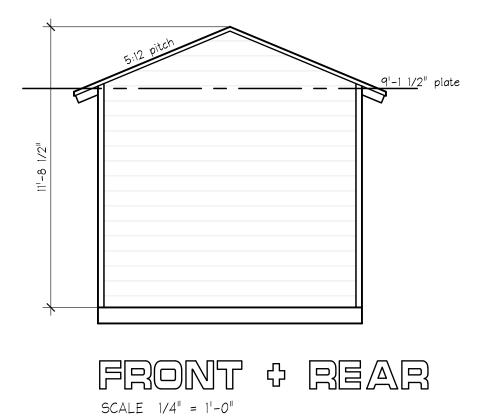
ELE	CTRICAL LEGEND
	Surface/Ceiling Mount Recessed Eyeball Mount Ground-up Landscape Flood Wall Mounted 6" LED Recessed Can Light 6" Vapor Recessed Can Light Single Flourescent Strip Double Flood w/ Motion Sensor (exterior) LED Fluorescent Lighting Exhaust Fan (minimum 90 cfm) Ceiling Heater Carbon Monoxide Detector Sub Panel Intercomm System Telephone Jack Bundled Cable (2 RG6 Coax, 2 CAT6, 2 Fiber) Network (CAT6 Only) Speaker (16/4 Speaker Wiring) Smoke and Carbon Monoxide Detector Duplex Outlet (125 volt) Appliance Outlet (240 volt) GFI Outlet (UL Approved) Ceiling Outlet (125 volt) Floor Outlet (pre-wire before pouring foundation) Single Light Switch Three Way Light Switch Light Swith with Dimmer Control Ceiling Fan (provide proper ceiling brace) Electrical Breaker Box (refer to electrician for siz
 Natior Provia groun exter All fi Provia Provia Verify prior Verify locatia Provia instru Verify owner 	lectrical work shall be done in accordance with nal Electric Code, Latest Edition de a J-Box below counter for dishwasher, ice ine, compactor and range. de waterproof covers on all exterior outlets and d fault interrupter receptacles in all wet and ior locations. xtures shall be UL Approved. de "button" at entry doors and door chimes. y water heater and HVAC electrical requirements to construction. y all outlet, switch, fixture, television and telephone ons with owner prior to construction. de light fixtures and outlets in attic as per owners ctions. y all light fixtures and plug type and location with prior to installation. rr all light fixtures in each room.

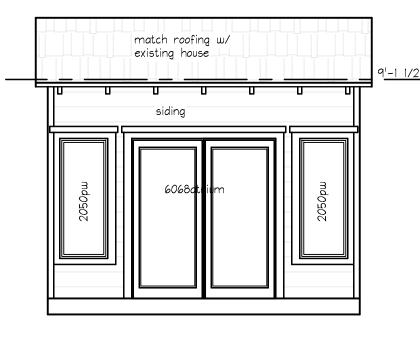
Roofing Notes:

- All roof rafters shall be 2x6's @ 24" o.c. unless otherwise noted.
 All ridges and valleys shall be 2x8's unless noted otherwise.
- 3. Purlins shall be placed to reduce rafter spans to 11'-4'' or less. Rafters, ridges, and valleys over 9'-6" spans shall be #2 S.Y. Pine or equal. Spans 9'-6" or less may be #3 S.Y. Pine.
- 5. Furr down 2x6 rafters with 2x2's in all areas of sloped ceilings. Attach with 3-1/2" screws @ 6" o.c.
- 6. Beam and purlin loads shall be distributed to walls or double ceiling joists by T columns of 2-2x6's.

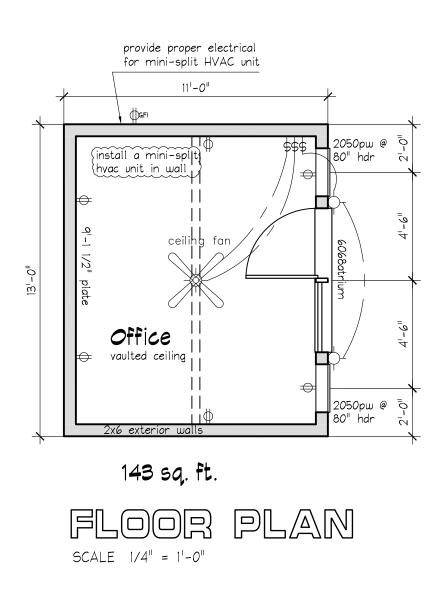
- Collar ties shall be placed @ 48" o.c. max at ridges.
 Struts shall be 2-2x4's at an angle greater than 46 degrees.
 All ceiling joists to be 2x6's @ 24" o.c. unless otherwise noted.
 Ceiling joists span for #2 S.Y. Pine or equal shall not exceed the following: 10.a. 2x6 11'-0" @ 24" o.c.

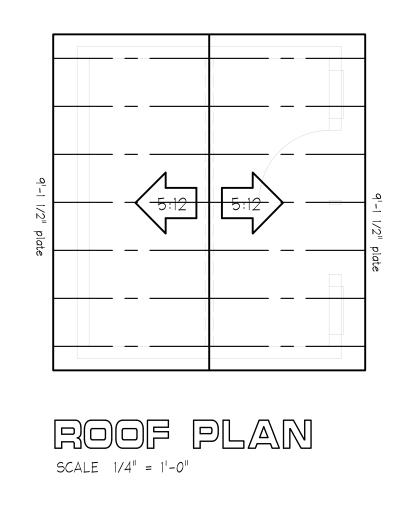
- 10.6. 2x8 11-0 @ 24 0.c. 10.6. 2x8 14'-2" @ 24" o.c. 10.c. 2x10 17'0" @ 24" o.c., 20'-9" @ 16" o.c. 11. Ceiling joists span for #3 S.Y. Pine or equal shall not exceed the following: 11.a. 2x6 8'-6" @ 24" o.c.
- 11.b. 2x8 10'-10" @ 24" o.c.
- 11.c. 2x10 21'-10" @ 24" o.c., 15'-8" @ 16" o.c. 12. Vent stacks shall be placed on roof planes not visible from street. All vent stacks and
- roof vents that are visible from street shall be painted to match roofing material. 13. Provide gutters around entire house. Gutter and downspouts to be installed according to
- owner preference. Splash blocks shall be installed at all downspouts. 14. Roofing material to be selected by owner. 15. Final roof material to be installed on 30 lbs felt on $\frac{5}{8}$ OSB plywood.

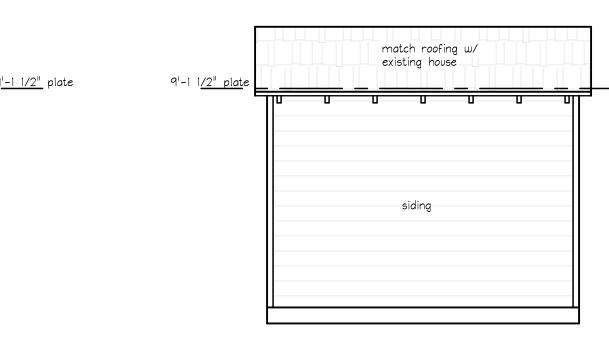




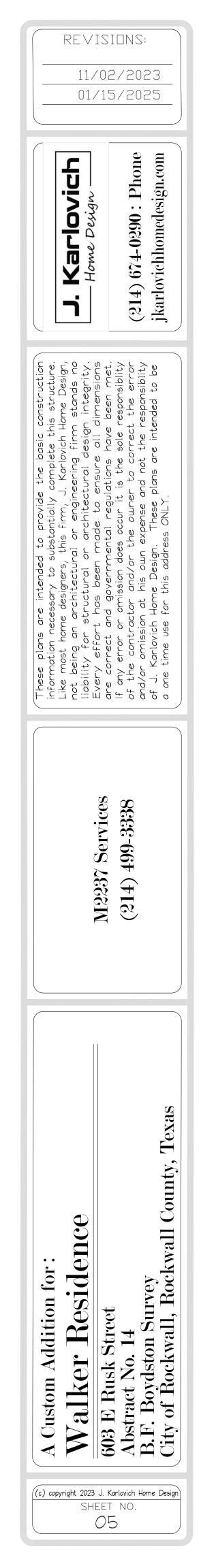
RIGHT SCALE 1/4'' = 1'-0''




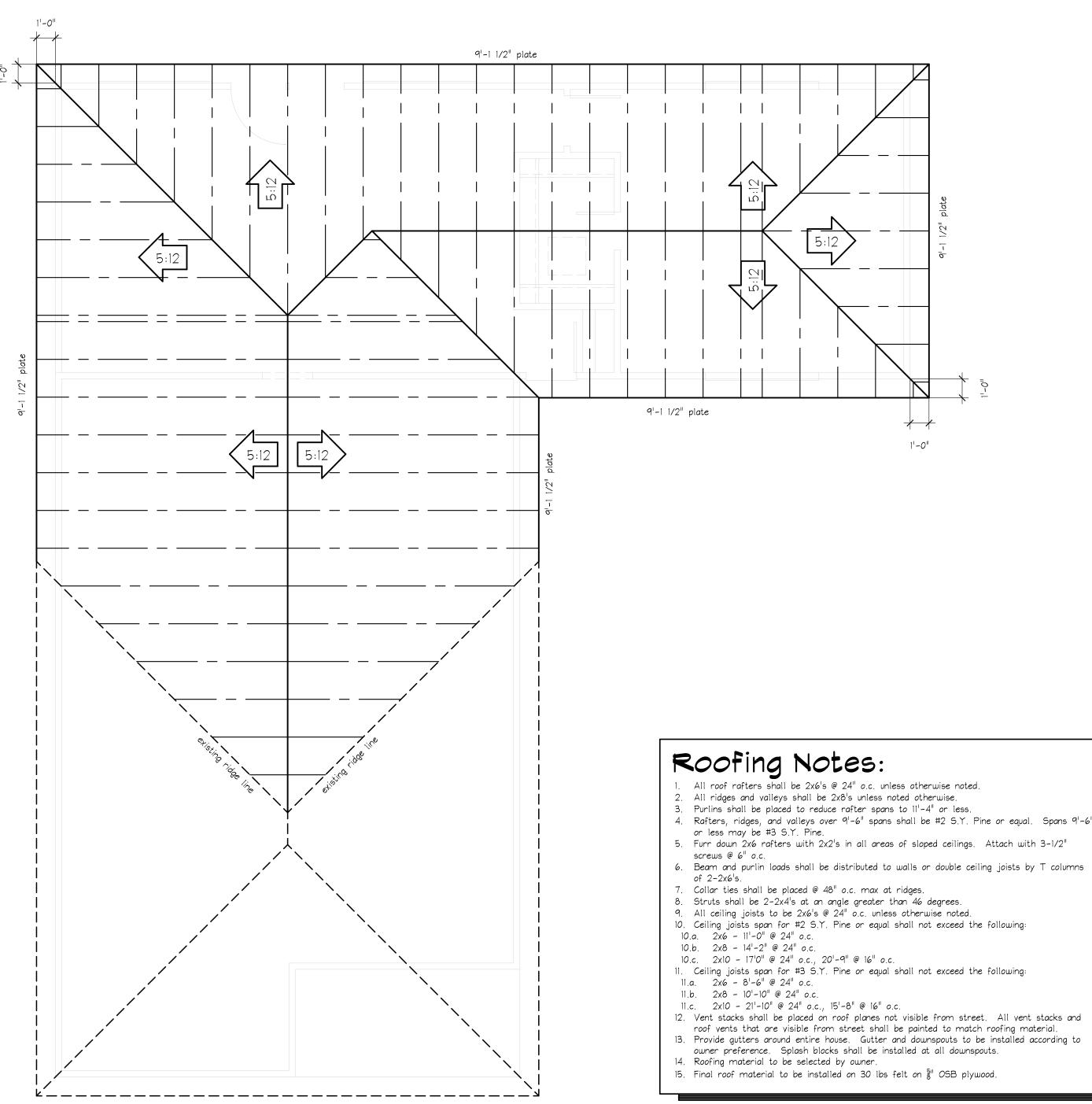




LEFT SCALE 1/4'' = 1'-0''



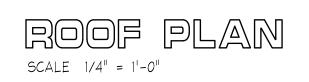


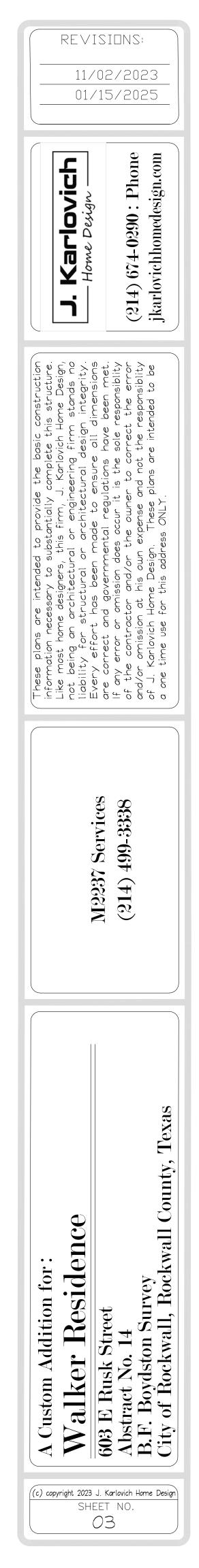


K	Roofing Notes:
1.	All roof rafters shall be 2x6's @ 24" o.c. unless otherwise note
2.	All ridges and valleys shall be 2x8's unless noted otherwise.
3.	Purlins shall be placed to reduce rafter spans to $11'-4"$ or less.
4	

- 4. Rafters, ridges, and valleys over 9'-6" spans shall be #2 S.Y. Pine or equal. Spans 9'-6"
- 6. Beam and purlin loads shall be distributed to walls or double ceiling joists by T columns

- 12. Vent stacks shall be placed on roof planes not visible from street. All vent stacks and






Project Description:

We are requesting approval for an addition to our primary residence that will improve its functionality while maintaining its original character. Our proposed project includes:

- A 701-square-foot addition, which will add a living room and a bedroom to the home. Our current home currently lacks a dedicated living room space. With this addition, the home will also become a three-bedroom residence that will better fit our family. The total square footage of the home will increase to 1551 square feet.
- A 10x12 detached home office, intended for remote work. This space will serve solely as a private workspace, with no in-person client visits or business-related foot traffic.

We will ensure the front exterior integrates with the existing home by using matching siding, windows, and roofing materials.









CITY OF ROCKWALL

HISTORIC PRESERVATION ADVISORY BOARD CASE MEMO

PLANNING AND ZONING DEPARTMENT 385 S. GOLIAD STREET • ROCKWALL, TX 75087 PHONE: (972) 771-7745 • EMAIL: PLANNING@ROCKWALL.COM

TO:	Historic Preservation Advisory Board
DATE:	February 20, 2025
APPLICANT:	Kelli Walker
CASE NUMBER:	H2025-005; Building Permit Fee Waiver for 603 E. Rusk Street

The applicant -- *Kelli Walker* -- is requesting the approval of a *Building Permit Fee Waiver* for the construction of an addition to an existing single-family home on the subject property. This request is being proposed in tandem with a Certificate of Appropriateness (COA) [*Case No. H2025-003*] and a *Small Matching Grant* [*Case No. H2025-004*]. On March 21, 2016, the City Council approved *Resolution No. 16-08* establishing the *Building Permit Fee Waiver Program* to provide an incentive for the <u>rehabilitation</u> or <u>restoration</u> of historic structures and other properties in certain areas of the City. For a residential property to be eligible for the *Building Permit Fee Waiver Program*, the property must be located within the Old Town Rockwall (OTR) Historic District or the Southside Residential Neighborhood Overlay (SRO) District and involve a minimum investment of \$5,000.00 for a rehabilitation or restoration project. Properties classified as <u>Contributing</u> (*i.e. High, Medium, or Low Contributing*) shall be eligible for a full waiver of building permit fees and properties classified as <u>Non-Contributing</u> shall be eligible for a reduction in permit fees of up to 50.00%. The applicant has provided a scope of work and a valuation of \$110,000.00 for the construction of the new addition. Based on the property's designation as <u>Low-Contributing</u>, the applicant would be eligible to request 100.00% reduction of the building permit fee under the *Building Permit Fee Waiver* program. The estimated building permit fees for this project is as follows:

PERMIT	FEE
SINGLE-FAMILY	\$336.48
[REMODEL/ADDITION]	[i.e. \$0.48/SF (MINIMUM FEE: \$125.00)]

In addition, the scope of work does <u>not</u> appear to be for the purpose of <u>restoration</u> of the existing home. The property's current *Low-Contributing* designation does make this project eligible for the building permit fee waiver; however, as recommended in the Certificate of Appropriateness (COA) case memo, staff is recommending that the designation of the property be changed from *Low-Contributing* to *Non-Contributing*. If approved, this would change the total eligible building permit fee waiver amount from a maximum of \$336.48 to \$168.24. Staff should note that requests for *Building Permit Fee Waivers* are discretionary decisions for the Historic Preservation Advisory Board (HPAB). Should the Historic Preservation Advisory Board (HPAB) have any questions concerning the applicant's request, staff and the applicant will be present at the <u>February 20, 2025</u> meeting.

	HISTORIC PRESERVATION ADVISORY BOARD APPLICATION City of Rockwall Planning and Zoning Department 385 S. Goliad Street Rockwall, Texas 75087			STAFF USE ONLY CASE NUMBER: MOTE: THE APPLICATION IS NOT CONSIDERED ACCEPTED BY THE CITY UNTIL THE PLANNING DIRECTOR HAS SIGNED BELOW. DIRECTOR OF PLANNING: DATE RECEIVED: RECEIVED BY:				
APPLICATION: IP CERTIFICATE OF APPROPRIATENESS (COA) ID COAL LANDMARK EVALUATION & DESIGNATION ID COAL LANDMARK EVALUATION & DESIGNATION ID SUILDING PERMIT WAIVER & REDUCTION PROGRAM IP SMALL MATCHING GRANT APPLICATION SPECIAL DISTRICTS (SELECT APPLICABLE): IP OLD TOWN ROCKWALL HISTORIC (OTR) DISTRICT IP PLANNED DEVELOPMENT DISTRICT 50 (PD-50) IS SOUTHSIDE RESIDENTIAL NEIGHBORHOOD OVERLAY (SRO) DISTRICT IP DOWNTOWN (DT) DISTRICT								
PROPERTY INFOR	MATION [PLEASE PRINT]							
ADDRESS	603 E Rusk Street							
SUBDIVISION	Proper 1D: 14470		LOT		BLOCK	120E		
IS THE OWNER OF THE PR		APPLICANT(S) IS/ARE OTHER, SPECIF APPLICANT(S) NAM ADDRES PHON E-MA (PLEASE PRINT) NEW CONSTRUCTION DTHER, SPECIFY: BLE): BLE): SUBJECTION ADDRESS				N RMED ON SITE. RTY, HISTORY,		
	ED WITH THIS APPLICATION.	STAFF RECOMMENDS	INAT PHOTOGRA			ERIOR OF THE		
	Discription on Separate ANT STATEMENT [ORIGINAL SIGNATURES REQU							
			REPRESENTATIV					





City of Rockwall Planning & Zoning Department 385 S. Goliad Street Rockwall, Texas 75087 (P): (972) 771-7745 (W): www.rockwall.com

The City of Rockwall GIS maps are continually under development and therefore subject to change without notice. While we endeavor to provide timely and accurate information, we make no guarantees. The City of Rockwall makes no warranty, express or implied, including warranties of merchantability and fitness for a particular purpose. Use of the information is the sole responsibility of the user.



City of Rockwall The City of Rockwall GIS maps are continually under development and therefore subject to change without notice. While we endeavor to provide Planning & Zoning Department 385 S. Goliad Street timely and accurate information, we make no guarantees. The City of Rockwall makes no warranty, express or implied, including warranties of Rockwall, Texas 75087 merchantability and fitness for a particular purpose. Use of the information (P): (972) 771-7745 is the sole responsibility of the user. (W): www.rockwall.com NASH S Feet 220 330 440 0 55 110 E INTERURBAN ST **CLARK ST** E KAUFMAN ST SAN ANTONIO ST N TYLER ST E RUSK ST S SAN ANTONIO ST S GLARK ST S TYLER ST E WASHINGTON ST Legend WADEDR Z Subject Property 200 Foot Buffer **Notified Properties**

Case Number:H2025-005Case Name:Building Permit Fee Waiver for a Low
Contributing PropertyCase Type:HistoricZoning:Single-Family 7 (SF-7) DistrictCase Address:603 E. Rusk Street

Date Saved: 2/3/2025 For Questions on this Case Call: (972) 771-7745



WIMPEE JOE AND BEAU WIMPEE 1800 DALTON RD ROCKWALL, TX 75087

BIRKENBACK JOSSEPH M & OLGA M 506 E RUSK ST ROCKWALL, TX 75087

> RASHELL NICOLE & JAKE 603 E RUSK ST ROCKWALL, TX 75087

GREEN JAMES KEITH II & HOLLY NICOLE 605 E WASHINGTON STREET ROCKWALL, TX 75087

> WEBB RODNEY D AND FRAN W 507 E RUSK ST ROCKWALL, TX 75087

> > HARPER VICKI DAWSON 605 E KAUFMAN ST ROCKWALL, TX 75087

HORNER ANDREA J 604 E. RUSK ST ROCKWALL, TX 75087

QUINTON BILLY & AUTUMN 102 N TYLER ST ROCKWALL, TX 75087

> RESIDENT 602 E RUSK ROCKWALL, TX 75087

RESIDENT 505 E KAUFMAN ROCKWALL, TX 75087 SMILEY KAREN APRIL INDEPENDENT ADMINISTRATOR - ESTATE OF ROBERT THOMAS WIKTORCH P.O. BOX 3061 WARMINSTER, PA 18974

> CLARK JENNIFER A 610 E KAUFMAN ST ROCKWALL, TX 75087

ROCKWALL COMMUNITY PLAYHOUSE 609 E RUSK ST ROCKWALL, TX 75087

ROCKWALL COMMUNITY PLAYHOUSE 609 E RUSK ST ROCKWALL, TX 75087

> HARPER VICKI DAWSON 605 E KAUFMAN ST ROCKWALL, TX 75087

WILLIAMS JERRY LANE 608 E RUSK ST ROCKWALL, TX 75087

VANILLA BEAN PROPERTIES SERIES 9 LLC 2 MANOR COURT HEATH, TX 75032

> RESIDENT 601 E WASHINGTON ROCKWALL, TX 75087

> RESIDENT 102 S CLARK ST ROCKWALL, TX 75087

RESIDENT

601 E KAUFMAN ST

ROCKWALL, TX 75087

RESIDENT 601 E RUSK ST ROCKWALL, TX 75087

HARPER LYDIA 1200 CLEVELAND STREET APT 327 DENTON, TX 76201

SMITH GREGORY P & MARILYN 610 E RUSK ST ROCKWALL, TX 75087

QUINTON BILLY & AUTUMN 102 N TYLER ST ROCKWALL, TX 75087

GLASS JERRY 301 MEADOWDALE DR

ROCKWALL, TX 75087

REEVES ASHLEY ELLEN & DANIEL GARRET 609 EAST WASHINGTON STREET

ROCKWALL, TX 75087

GALVAN CARMAN 604 E KAUFMAN ST ROCKWALL, TX 75087

DUTT JOHN RICHARD JR ETUX

505 E WASHINGTON ST

ROCKWALL, TX 75087

HARPER VICKI DAWSON

VANILLA BE/ 2 H

neath, 1x /3032

WILLIAMS JERRY LANE

PUBLIC NOTICE PLANNING AND ZONNING DEPARTMENT PHONE: (972) 771-7745

Property Owner and/or Resident of the City of Rockwall:

You are hereby notified that the Historic Preservation Advisory Board will consider the following application:

Case No. H2025-005: Building Permit Fee Waiver for 603 E. Rusk Street

Hold a public hearing to discuss and consider a request by Kelli Walker for the approval of a Building Permit Fee Waiver for an Addition to a Low Contributing Property being a 0.25-acre tract of land identified as Block 120E of the B. F. Boydston Addition, City of Rockwall, Rockwall County, Texas, situated within the Old Town Rockwall (OTR) Historic District, zoned Single-Family 7 (SF-7) District, addressed as 603 E. Rusk Street, and take any action necessary.

For the purpose of considering the effects of such a request, the Historic Preservation Advisory Board will hold a public hearing on Thursday, February 20, 2025 at 6:00 PM. This hearing will be held in the City Council Chambers at City Hall, 385 S. Goliad Street.

As an interested property owner, you are invited to attend these meetings. If you prefer to express your thoughts in writing please return the form to:

Bethany Ross Rockwall Planning and Zoning Dept.q1qAZ 385 S. Goliad Street Rockwall, TX 75087

You may also email your comments to the Planning Department at planning@rockwall.com. If you choose to email the Planning Department please include your name and address for identification purposes.

Your comments must be received by Thursday, February 20, 2025 at 4:00 PM to ensure they are included in the information provided to the Historic Preservation Advisory Board.

Sincerely,

Ryan Miller, AICP Director of Planning & Zoning

PLEASE RETURN THE BELOW FORM

Case No. H2025-005: Building Permit Fee Waiver for 603 E. Rusk Street

Please place a check mark on the appropriate line below:

I am in favor of the request for the reasons listed below.


I am opposed to the request for the reasons listed below.


Name:

Address:

Tex. Loc. Gov. Code, Sec. 211.006 (d) If a proposed change to a regulation or boundary is protested in accordance with this subsection, the proposed change must receive, in order to take effect, the affirmative vote of at least three-fourths of all members of the governing body. The protest must be written and signed by the owners of at least 20 percent of either: (1) the area of the lots or land covered by the proposed change; or (2) the area of the lots or land immediately adjoining the area covered by the proposed change and extending 200 feet from that area.


PLEASE SEE LOCATION MAP OF SUBJECT PROPERTY ON THE BACK OF THIS NOTICE


















1/15/2025 9:10:22 PM, ARCH D, 0.25:12 For Construction Use

	ectrical legend		
	Surface/Ceiling Mount		
Ø	Recessed Eyeball Mount		
+0	Ground-up Landscape Flood		
- -	Wall Mounted		
	6" LED Recessed Can Light		
-¢-	6" Vapor Recessed Can Light		
	Single Flourescent Strip		
\$	Double Flood w/ Motion Sensor (exterior)		
	LED Fluorescent Lighting		
\bigcirc	Exhaust Fan (minimum 90 cfm)		
ht	Ceiling Heater		
0	Carbon Monoxide Detector		
٩	Sub Panel		
ы	Intercomm System		
	Telephone Jack		
	Bundled Cable (2 RG6 Coax, 2 CAT6, 2 Fiber)		
\otimes	Network (CAT6 Only) Speaker (16/4 Speaker Wiring)		
) E	Smoke and Carbon Monoxide Detector		
<u>¢</u>	Duplex Outlet (125 volt)		
Φ	Appliance Outlet (240 volt)		
∳GFI	GFI Outlet (UL Approved)		
ø	Ceiling Outlet (125 volt)		
Ð	Floor Outlet (pre-wire before pouring foundation)		
\$	Single Light Switch		
\$3	Three Way Light Switch		
\$ DIM	Light Swith with Dimmer Control		
\times	Ceiling Fan (provide proper ceiling brace)		
	Electrical Breaker Box (refer to electrician for size)		
Notes:			
1. All e	electrical work shall be done in accordance with		
	nal Electric Code, Latest Edition ide a J-Box below counter for dishwasher, ice		
	nine, compactor and range.		
	ide waterproof covers on all exterior outlets and nd fault interrupter receptacles in all wet and		
	rior locations.		
	ixtures shall be UL Approved.		
	ide "button" at entry doors and door chimes. fy water heater and HVAC electrical requirements		
prior	to construction.		
	fy all outlet, switch, fixture, television and telephone ions with owner prior to construction.		
8. Prov			
	instructions.		
9. Verify all light fixtures and plug type and location with			


ping typ owner prior to installation. 10. Center all light fixtures in each room.




REVISIONS:

R311.1 Means of egress. Dwellings shall be provided with a R310.2.3.1 Ladder and steps. Window wells with a means of egress in accordance with this section. The means of egress shall provide a continuous and unobstructed path of vertical and horizontal egress travel from all portions of the dwelling to the required egress door without requiring travel through a garage. The required egress door shall open directly required to comply with Sections R311.7 and R311.8. into a public way or to a yard or court that opens to a public Ladders or rungs shall have an inside width of not less than 12 inches (305 mm), shall project not less than 3 inches (76 mm) from the wall and shall be spaced not more than 18 inches (457 mm) on center vertically for the full height of the window well. **R312.2 Window fall protection.** Window fall protection shall be provided in accordance with Sections R312.2.1 and R312.2.2. R312.2.1 Window sills. In dwelling units, where the top of the sill of an operable window opening is located less than 24 inches (610 mm) above the finished floor and greater than 72 inches (1829 mm) above the finished grade or other surface below on the exterior of the building, the operable window shall comply with one of the following: 1. Operable windows with openings that will not allow a 4-inch-diameter (102 mm) sphere to pass through the opening where the opening is in its largest opened position.2. Operable windows that are provided with window fall R310.2.3 Window wells. The horizontal area of the window prevention devices that comply with ASTM F 2090.

3. Operable windows that are provided with window opening control devices that comply with Section R312.2.2 R312.2.2 Window opening control devices. Window opening control devices shall comply with ASTM F 2090. The window opening control device, after operation to release the control device allowing the window to fully open, shall not reduce the net clear opening area of the window unit to less than the area required by Section R310.2.1.








Notes:

- 2. All dimensions are from face of stud to face of stud unless otherwise noted.
- 4. All framing shall be done in accordance with IBC latest edition.
- 6. Exterior sheathing shall be $\frac{5}{8}$ OSB.
- 9. Provide $\frac{1}{2}$ "moisture resistant" gypsum board at all wet locations. 10. All finishes to be chosen and verified by owner.
- 11. Contractor shall field verify all cabinet dimensions before fabrication.
- 13. Provide $\frac{1}{2}$ cement board for tile backer.
- 14. Provide min. 4 gang 2x4 studs at glue-lam bearing.
- 15. All work shall be in accordance with National Plumbing Code, Latest Edition.
- 17. Verify all column type, size, and material with owner prior to construction.
- 20. All bath and toilet area walls shall have water resistant gypsum boards.
- 21. All plumbing walls shall be 2x6.

MASTER REVISION INDEX			
SHEET #	DESCRIPTION	SCALE	
I	PLOT PLAN	"= 0'-0"	
2	DEMO PLAN & REMODEL PLAN W/ ELECTRICAL	/4"= '-0"	
3	FOUNDATION LAYOUT & ROOF PLAN	/4"= '-0"	
4	FRONT, REAR, LEFT, & RIGHT ELEVATION	/4"= '-0"	
5	DETACHED BUILDING CONSTRUCTION PLANS	/4"= '-0"	
6	STANDARD DETAILS	N.T.S.	





1. Do not scale drawings, follow dimensions only. All structural information shown for reference purposes only. Contractor shall have licensed structural engineer review and design all structural elements such as all framing walls, beams, connections, headers, joists and rafters.

3. Window sizes indicated on plans are noted by approximate rough openings size. Verify window sizes and "owner furnish windows" with owner prior to construction. Refer to plans and exterior elevations for window types.

5. Spread studs at tub ends to accommodate plumbing and provide blocking, top and bottom, at shower to secure plumbing.

7. All interior walls shall be covered with 🖞 gypsum board with metal corner reinforcing. Drywall finish should include taping over joints, applying joint compound and sanding the compound for a smooth finish. Verify with owner the level of drywall texturing. 8. All walls and ceilings in garage and garage storage areas to have 🖁 Type-X gypsum board with 1-hour fire rating. All exterior doors in garage and attic access to be metal or solid core with a 20 minute fire rating.

12. All millwork to be chosen and verified by owner. Contractor shall submit "shop drawings" at owners request.

16. Contractor shall provide HVAC "duct layout" for approval prior to fabrication. For coordination with fixtures and diffuser location.

18. Prefabricated fireplace construction shall meet or exceed all applicable codes regarding use of fire separations, clearances, etc. It is the contractor's responsibility to ensure that all items and construction meet or exceed code. Overall flue height shall be coordinated to match height shown on plans and shall not exceed the top of chimney chase as constructed. All fireplace chase walls shall be insulated inside and outside. Provide horizontal "draft stops" at each floor level by packing 6" (R19) insulation between 2x4 joists. 19. Provide combustion air vents with screen and back damper for fireplaces, wood stoves and any appliance with an open flame.

22. Bedroom windows shall have a minimum net clear opening of 5.7 square feet, a minimum net clear openable width of 20", a minimum net clear openable height of 24", and have a maximum finish sill height of 42" from finished floor. All glass located within 18" of floor, 24" of a door or located within 60" of floor at bath tubs, whirlpools, showers, saunas, steam rooms, or hot tubs shall be tempered. 23. Attic HVAC units shall be located within 20' of its service opening. Return air grills shall not be located within 10' of a gas fired appliance. 24. All exposed insulation shall have a flame spread rating of less than 25 and a smoke density rating of less than 450.

APPLICABLE CODES

2021 INTERNATIONAL FIRE CODE
2021 INTERNATIONAL BUILDING CODE
2021 INTERNATIONAL PLUMBING CODE
2020 NATIONAL ELECTRICAL CODE
2021 INTERNATIONAL RESIDENTIAL CODE
2021 INTERNATIONAL ENERGY CONSERVATION CODE
2021 INTERNATIONAL FUEL & GAS CODE
2021 INTERNATIONAL GREEN CONSTRUCTION CODE

 These plans are intended to provide the basic construction information necessary to substantially complete this structure. Like most home designers, this firm, J. Karlovich Home Design, not being an architectural or engineering firm stands no indentity for structural or architectural design integrity. Every refrort has been made to ensure all dimensions are correct and governmental regulations have been met. If any error or amission does occur it is the sole responsibility of the contractor and/or the new necessary to some design. These plans are intended to be just are to this address ONLY. (214) 499-3338 (214) 499-3338 (214) 409-3338 (214) 409-3338 (214) 409-3338 (214) 409-3338 (214) 409-3338 (214) 409-3338 (214) 674-0290 : Phone design. These plans are intended to be just and a sole time use for this address ONLY.
M2237 Services (214) 499-3338

1/15/2025 9:12:03 PM, ARCH D, 0.25:12, For Construction Use


ELE	CTRICAL LEGEND
	Surface/Ceiling Mount Recessed Eyeball Mount Ground-up Landscape Flood Wall Mounted 6" LED Recessed Can Light 6" Vapor Recessed Can Light Single Flourescent Strip Double Flood w/ Motion Sensor (exterior) LED Fluorescent Lighting Exhaust Fan (minimum 90 cfm) Ceiling Heater Carbon Monoxide Detector Sub Panel Intercomm System Telephone Jack Bundled Cable (2 RG6 Coax, 2 CAT6, 2 Fiber) Network (CAT6 Only) Speaker (16/4 Speaker Wiring) Smoke and Carbon Monoxide Detector Duplex Outlet (125 volt) Appliance Outlet (240 volt) GFI Outlet (UL Approved) Ceiling Outlet (125 volt) Floor Outlet (pre-wire before pouring foundation) Single Light Switch Three Way Light Switch Light Swith with Dimmer Control Ceiling Fan (provide proper ceiling brace) Electrical Breaker Box (refer to electrician for siz
 Natior Provia groun exter All fi Provia Provia Verify prior Verify locatia Provia instru Verify owner 	lectrical work shall be done in accordance with nal Electric Code, Latest Edition de a J-Box below counter for dishwasher, ice ine, compactor and range. de waterproof covers on all exterior outlets and d fault interrupter receptacles in all wet and ior locations. xtures shall be UL Approved. de "button" at entry doors and door chimes. y water heater and HVAC electrical requirements to construction. y all outlet, switch, fixture, television and telephone ons with owner prior to construction. de light fixtures and outlets in attic as per owners ctions. y all light fixtures and plug type and location with prior to installation. rr all light fixtures in each room.


Roofing Notes:

- All roof rafters shall be 2x6's @ 24" o.c. unless otherwise noted.
 All ridges and valleys shall be 2x8's unless noted otherwise.
- 3. Purlins shall be placed to reduce rafter spans to 11'-4'' or less. Rafters, ridges, and valleys over 9'-6" spans shall be #2 S.Y. Pine or equal. Spans 9'-6" or less may be #3 S.Y. Pine.
- 5. Furr down 2x6 rafters with 2x2's in all areas of sloped ceilings. Attach with 3-1/2" screws @ 6" o.c.
- 6. Beam and purlin loads shall be distributed to walls or double ceiling joists by T columns of 2-2x6's.


- Collar ties shall be placed @ 48" o.c. max at ridges.
 Struts shall be 2-2x4's at an angle greater than 46 degrees.
 All ceiling joists to be 2x6's @ 24" o.c. unless otherwise noted.
 Ceiling joists span for #2 S.Y. Pine or equal shall not exceed the following: 10.a. 2x6 11'-0" @ 24" o.c.


- 10.6. 2x8 11-0 @ 24 0.c. 10.6. 2x8 14'-2" @ 24" o.c. 10.c. 2x10 17'0" @ 24" o.c., 20'-9" @ 16" o.c. 11. Ceiling joists span for #3 S.Y. Pine or equal shall not exceed the following: 11.a. 2x6 8'-6" @ 24" o.c.
- 11.b. 2x8 10'-10" @ 24" o.c.
- 11.c. 2x10 21'-10" @ 24" o.c., 15'-8" @ 16" o.c. 12. Vent stacks shall be placed on roof planes not visible from street. All vent stacks and
- roof vents that are visible from street shall be painted to match roofing material. 13. Provide gutters around entire house. Gutter and downspouts to be installed according to
- owner preference. Splash blocks shall be installed at all downspouts. 14. Roofing material to be selected by owner. 15. Final roof material to be installed on 30 lbs felt on $\frac{5}{8}$ OSB plywood.







RIGHT SCALE 1/4'' = 1'-0''









LEFT SCALE 1/4'' = 1'-0''









K	Roofing Notes:
1.	All roof rafters shall be 2x6's @ 24" o.c. unless otherwise note
2.	All ridges and valleys shall be 2x8's unless noted otherwise.
3.	Purlins shall be placed to reduce rafter spans to $11'-4"$ or less.
4	

- 4. Rafters, ridges, and valleys over 9'-6" spans shall be #2 S.Y. Pine or equal. Spans 9'-6"
- 6. Beam and purlin loads shall be distributed to walls or double ceiling joists by T columns

- 12. Vent stacks shall be placed on roof planes not visible from street. All vent stacks and






Project Description:

We are requesting approval for an addition to our primary residence that will improve its functionality while maintaining its original character. Our proposed project includes:

- A 701-square-foot addition, which will add a living room and a bedroom to the home. Our current home currently lacks a dedicated living room space. With this addition, the home will also become a three-bedroom residence that will better fit our family. The total square footage of the home will increase to 1551 square feet.
- A 10x12 detached home office, intended for remote work. This space will serve solely as a private workspace, with no in-person client visits or business-related foot traffic.

We will ensure the front exterior integrates with the existing home by using matching siding, windows, and roofing materials.









CITY OF ROCKWALL

HISTORIC PRESERVATION ADVISORY BOARD CASE MEMO

PLANNING AND ZONING DEPARTMENT 385 S. GOLIAD STREET • ROCKWALL, TX 75087 PHONE: (972) 771-7745 • EMAIL: PLANNING@ROCKWALL.COM

TO:	Historic Preservation Advisory Board
DATE:	February 20, 2025
APPLICANT:	Kevin McNeely
CASE NUMBER:	H2025-006; Certificate of Appropriateness (COA) for 505 Williams Street

SUMMARY

Hold a public hearing to discuss and consider a request by Kevin McNeely for the approval of a <u>Certificate of Appropriateness</u> (<u>COA</u>) for Roof Replacement and Detached Garage for a High Contributing Property being a 0.27-acre parcel of land identified as Lot B, Block 12, F&M Addition, City of Rockwall, Rockwall County, Texas, situated within the Old Town Rockwall (OTR) Historic District, zoned Single-Family 7 (SF-7) District, addressed as 505 Williams Street, and take any action necessary.

BACKGROUND

The subject property is a part of the Old Town Rockwall, and was annexed prior to 1934 based on the 1934 Sanborn Maps. According to the 2017 Historic Resource Survey, the subject property is classified as a High-Contributing property. According to the Rockwall Central Appraisal District (RCAD), existing on the subject property are a ~1,934 SF single-family home, a 224 SF covered porch, and an outbuilding/garage that was constructed in 1920. Staff should note that the 2017 Historic Resources Survey indicates that the structures were actually built in 1925 per the Sanborn Maps, and that the outbuilding/garage and single-family home were both determined to be High Contributing structures. Also existing on the subject property is a 100 SF storage building and a 528 SF detached garage that were both built in 2003. The existing single-family home is a one (1) story bungalow built with craftsman style influences. This property was originally known as the Camp House. On June 18, 2020, the Historic Preservation



FIGURE 1: AUGUST 10, 2012

Advisory Board (HPAB) approved a Small Matching Grant [*i.e. Case No. H2020-002*] and a Certificate of Appropriateness (COA) [*i.e. Case No. H2020-003*] to allow the construction of a new residential fence on the subject property.

PURPOSE

The applicant is requesting approval of a <u>Certificate of Appropriateness (COA)</u> for the purpose of replacing the existing metal roof with a composite shingle roof and the construction of a new detached garage on the subject property. The applicant has indicated that the current garage structure will be demolished along with a damaged storm shelter.

ADJACENT LAND USES AND ACCESS

The subject property is located at 505 Williams Street. The land uses adjacent to the subject property are as follows:

<u>North</u>: Directly north of the subject property is the boundary of the Old Town Rockwall Historic District. Beyond this is a 0.145-acre parcel of land with a single-family home that was constructed in 1985 and that faces onto Austin Street (*i.e. 506 Austin Street*). North of this property is a 0.111-acre tract of land (*i.e. a portion of Lot 13 of the F&M Subdivision*) -- owned by the property owner at 507 Parks Street -- that has a ~600 SF detached garage built in

1980 and a ~480 SF carport built in 2018 situated on it. Beyond this is a 0.163-acre parcel of land with a ~910 SF single-family home that was constructed in 1948. All of these properties are zoned Single-Family 7 (SF-7) District.

- South: Directly south of the subject property is Williams Street, which is identified as a *Minor Collector* on the City's Master Thoroughfare Plan contained in the OURHometown Vision 2040 Comprehensive Plan. Beyond this is a ~1,982 SF single-family home built in 1925 situated on a 0.45-acre parcel of land (*i.e. 504 Williams Street*). According to the 2017 Historic Resource Survey, this property is designated as a *High Contributing Property*, and is identified as one (1) of the two (2) sister homes (*the other is at 602 Park Street*). Beyond this is a vacant 0.7240-acre parcel of land (*i.e. Block 18 of the F&M Addition*) which is identified as a *Non-Contributing Property*. All of these properties are zoned Single-Family 7 (SF-7) District and are located within the Old Town Rockwall Historic District.
- *East*: Directly east of the subject property is an unpaved 20-foot alleyway, which is currently not being used. East of this right-of-way is 507 Williams Street, which is a 0.228-acre *Non-Contributing* parcel of land with a ~1,809 SF single-family home that was constructed in 1940 situated on it. Beyond this is 509 Williams Street, which is a 0.228-acre parcel of land with a 1,354 SF single-family home built in 1975 situated on it. All of these properties are zoned Single-Family 7 (SF-7) District and are located within the Old Town Rockwall Historic District.
- <u>West</u>: Directly west of the subject property is 501 Williams Street, which is a 0.176-acre parcel of land with a ~1,542 SF single-family home built in 1999 situated on it. Beyond this is Austin Street, which is identified as a R2U (*residential, two [2] lane, undivided roadway*) on the Master Thoroughfare Plan contained in the OURHometown Vision 2040 Comprehensive Plan. Beyond this is a 0.386-acre parcel of land with a ~2,666 SF single-family home built in 1920 situated on it (*i.e. 501 Williams Street*). According to the 2017 Historic Resource Survey, this property is designated as a *High Contributing Property*. All of these properties are zoned Single-Family 7 (SF-7) District and are located within the Old Town Rockwall Historic District.

<u>MAP 1</u>: LOCATION MAP YELLOW: SUBJECT PROPERTY



CHARACTERISTICS OF THE PROJECT

The applicant is proposing to replace the existing metal roof with a composite shingle roof along with the construction of a new detached garage. The applicant has indicated that due to the poor conditions of the garage and roof, which have been deemed uninsurable, the current garage structure will be demolished along with a damaged storm shelter. The new detached garage will replace the existing one on the subject property and will be a 600 SF, metal building on a concrete slab. It will consist of ten (10) foot walls, two (2) roll-up garage doors, and a metal access door. The total height of the structure will be less than 15-feet tall and will have a small portion of the roof visible from the front of the property.

CONFORMANCE TO THE HISTORIC DISTRICT GUIDELINES & CITY'S CODES

According to Subsection 06.03(F), Certificate of Appropriateness (COA) for Alteration or New Construction, of Article 05, District Development Standards, of the Unified Development Code (UDC), "(t)he provisions of this ordinance [Historic Overlay (HOV) District] shall apply only to those properties ... which meet the following criteria: [1] either be a designed historical landmark or be wholly or partially located within a designated historic district, and [2] either be a contributing property as defined by *Subsection B* or be located within 200-feet of a contributing property." In this case, the subject property meets all of the criteria for a property that would require a Certificate of Appropriateness (COA). Specifically, it is situated wholly within the Old Town Rockwall (OTR) Historic District and is designated as a *High Contributing Property*. A contributing property is defined as "a building, site, structure or object which adds to the historical architectural qualities, historical associations or archaeological value for which a property or district is significant because it was present during the period of significance." In addition, Section 06, *Certificate of Appropriateness (COA)*, of Article 11, *Development Applications and Review Procedures*, of the Unified Development Code (UDC) states that "(a)ny person carrying out any work that requires a building permit for exterior alteration, restoration, new construction, moving or demolition of a property within a historic district that is visible must first obtain a Certificate of Appropriateness (COA) from the Historic Preservation Advisory Board (HPAB) ..."

In reviewing the applicant's request against Section 07, *Building Standards*, of Appendix D, *Historic Preservation Guidelines*, of the Unified Development Code (UDC) the following guidelines apply:

- <u>Height</u>. Section 07, Building Standards, of Appendix D, Historic Preservation Guidelines, of the Unified Development Code (UDC), states that "all new buildings and additions shall be constructed to a height and number of stories which are consistent and compatible with existing neighboring historic buildings or structures in the same block face." In this case, the proposed detached metal building will be less than 15-feet, which is the maximum allowable height for this type of structure in the district.
- <u>Building Facades and Materials</u>. Section 07, Building Standards, of Appendix D, Historic Preservation Guidelines, of the Unified Development Code (UDC), states that "materials, structural and decorative elements and the manner in which they are used, applied or joined together should be typical of the style and period of the existing structure. New additions, alterations and new construction should be visually compatible with neighboring historic buildings or structures." In this case, the proposed detached garage will be a metal building on a concrete slab. The applicant has indicated that the structure will be wind and fire resistant and will have a longer life span than a wood-framed structure.
- <u>Roofs</u>. According to Section 07, *Building Standards*, of Appendix D, *Historic Preservation Guidelines*, of the Unified Development Code (UDC), "(r)oof materials/colors should be visually compatible and compliment the style and period of the structure." In this case, the proposed roof will be a composite shingle roof. While the proposed material is not architecturally compatible with the style or period of the home, staff does not feel it will negatively impair the historical presence of the overall home.
- <u>Rear Yards</u>. Section 07, *Building Standards*, of Appendix D, *Historic Preservation Guidelines*, of the Unified Development Code (UDC), states that "Garages, storage buildings and out buildings are allowed in the rear yard...these structures should reflect the character of the existing residence and be compatible in terms of scale, height, size, roof shape, materials, and detailing." In this case, the applicant is proposing a 600 SF metal garage. While the placement of the proposed building falls in line with the standards, the building materials are <u>not</u> compatible with the existing residence.

According to Subsection 06.03(G)(5), *Standards of Approval*, of Article 05, *District Development Standards*, of the Unified Development Code (UDC), "the Historic Preservation Advisory Board (HPAB) must approve the application for a Certificate of

Appropriateness if it determines that ... the application will not adversely affect the character of the site; and the proposed work is consistent with the regulations contained in this section [*i.e.*] and proposed preservation criteria ..." The applicant's proposed scope of work does not appear to impair the historical integrity of the property; however, approval of a Certificate of Appropriateness (COA) is a discretionary decision for the Historic Preservation Advisory Board (HPAB).

According to Subsection 07.04, Accessory Structure Development Standards, of Article 05, District Development Standards, of the Unified Development Code (UDC), the Single-Family 7 (SF-7) District allows one (1) detached garage being 625 SF in size. Detached garages shall include a minimum of one (1) garage bay door large enough to pull and park a standard size motor vehicle [*i.e. vehicle that is a minimum of nine (9) feet by 18-feet*] inside the structure. In addition, a detached garage must be accessible front the front, rear, or side yard by a standard with, concrete driveway that has a minimum length of 20-feet of driveway pavement. Detached garages accessible from the front shall be a minimum of 20-feet behind the front façade of the primary structure. In this case, there is an existing structure that will be removed and the proposed detached garage will be 600 SF. The proposed garage will be the only remaining structure on the subject property with the exception of the primary home. In addition, the structure will have two (2) roll-up bay doors along with a metal access door. Based on this, the proposed building meets all of the requirements for a *Detached Garage* as stipulated by Article 05, *District Development Standards*, of the Unified Development Code (UDC).

As stated previously, the current garage structure and a storm shelter will be removed from the subject property. According to Section 10, *Demolition By Neglect*, of Appendix D, *Historic Preservation Guidelines*, of the Unified Development Code (UDC), "demolition-by-neglect is the absence of maintenance of any structure that results in the deterioration and threatens the preservation of the structure." In this case, the applicant has indicated that both the existing garage structure and storm shelter are damaged and in poor condition. By removing these structures, staff does not feel that the overall home's architectural and historical integrity will be affected or negatively impaired.

NOTIFICATIONS

On February 3, 2025, staff mailed 24 property owner notifications to property owners and occupants within 200-feet of the subject property. At the time this report was drafted, staff had not received any notices returned regarding the applicant's request.

CONDITIONS OF APPROVAL

If the Historic Preservation Advisory Board (HPAB) chooses to approve the request for a <u>Certificate of Appropriateness (COA)</u>, staff would propose the following conditions of approval:

- (1) The applicant must apply for a Demolition Permit and a Building Permit through the Building Inspections Department.
- (2) Any construction resulting from the approval of this request shall conform to the requirements set forth by the Unified Development Code (UDC), the International Building Code (IBC), the Rockwall Municipal Code of Ordinances, city adopted engineering and fire codes and with all other applicable regulatory requirements administered and/or enforced by the state and federal government.

	BOARD City of Roc	nd Zoning Department	ON /	ADVISORY	<u>NOTE:</u> THE APPLICA THE CITY UNTIL THE DIRECTOR OF DATE	E NUMBER: ATION IS NOT CONSIDERED ACCEPTED BY E PLANNING DIRECTOR HAS SIGNED BELOW.
APPLICATION: CERTIFICATE OF J CONTINUED OF A SUILDING PERMIT SMALL MATCHING SPECIAL DISTRICTS OLD TOWN ROCK PLANNED DEVELO SOUTHSIDE RESII DOWNTOWN (DT)	K EVALUATION & DE WAIVER & REDUCT GRANT APPLICATIO (SELECT APPLICABLE): WALL HISTORIC (OT DENTIAL NEIGHBORI DENTIAL NEIGHBORI	ŚIGNÁTION ION PROGRAM DN R) DISTRICT		LANDMARKED Diffigh Contrie Di Medium Cont Di Low Contrib Di Non-Contrib	BUTING PROPERTY IRIBUTING PROPERTY BUTING PROPERTY BUTING PROPERTY USE OF THE SUBJECT	, ,
PROPERTY INF	ORMATION (PL	EASE PRINT]				10 M
ADDRESS	505 W	ILCIAMS ST.				
SUBDIVISION	FEM A	DOITION			LOT	B BLOCK 12
OWNER/APPLIC	ANT/AGENT	NFORMATION [PLEASE PR	NINT/CH	ECK THE PRIMARY COM	TACT/ORIGINAL SIG	VATURES ARE REQUIRED]
		RIMARY CONTACT? 🕅 YES 🔲 I				
CHECK THIS BO	X IF OWNER AND	APPLICANT ARE THE SAME.			Y:	
OWNER(S) NAME	KEVIN M	CHEELY		APPLICANT(S) NAM	E	
ADDRESS	505 WIL	LIAMS ST.		ADDRES	S	
	ROCKWAL	L,TX				
PHONE	972-800-	0805		PHON	E	
E-MAIL	Kevinme 4	13@gmail.com		E-MAI	L	
SCOPE OF WOR	RK/REASON F	OR EVALUATION REQU	JEST	[PLEASE PRINT]		
CONSTRUCTION TYPE		EXTERIOR ALTERATION		EW CONSTRUCTION		
				THER, SPECIFY:		
ESTIMATED COST OF	CONSTRUCTION/DE	MOLITION OF THE PROJECT (IF AI	PPLICAI	BLE): \$ 29,	000	
FOR LOCAL LANDMAR	RK EVALUATION & D ENT CONDITIONS, ST	ESIGNATION REQUESTS INDICAT TATUS, CURRENT OR PAST USE(S)	'E ANY	ADDITIONAL INFORMAT	ION YOU MAY HAVE	ORK THAT WILL BE PERFORMED ON SITE. CONCERNING THE PROPERTY, HISTORY, OF THE INTERIOR AND EXTERIOR OF THE
REPLACE	GUSTING	DETACHED GARAG	é	WITH 600	saume F	DOT METAL
GARAGE	ON SLAB					
I ACKNOWLEDGE T MY KNOWLEDGE. FOR THIS CASE TO	HAT I HAVE READ FURTHERMORE, I BE APPROVED.	MENT IORIGINAL SIGNATURE THIS APPLICATION AND THA UNDERSTAND THAT IT IS NE	T ALL	INFORMATION CONT	AINED HEREIN IS T EPRESENTATIVE TO	RUE AND CORRECT TO THE BEST OF D BE PRESENT AT A PUBLIC HEARING
OWNER'S SIGNATI	JRE Kon	Ma	-	APPLICANT'S SIGN	ATURE	
HISTORIC PRESE	RVATION ADVISOR	Y BOARD APPLICATION . CITY OF	ROCK	WALL + 385 SOUTH GO	LIAD STREET + ROCK	NALL TR 75087 • 10 19721 221.2245





City of Rockwall Planning & Zoning Department 385 S. Goliad Street Rockwall, Texas 75087 (P): (972) 771-7745 (W): www.rockwall.com

The City of Rockwall GIS maps are continually under development and therefore subject to change without notice. While we endeavor to provide timely and accurate information, we make no guarantees. The City of Rockwall makes no warranty, express or implied, including warranties of merchantability and fitness for a particular purpose. Use of the information is the sole responsibility of the user.



City of Rockwall The City of Rockwall GIS maps are continually under development and therefore subject to change without notice. While we endeavor to provide Planning & Zoning Department 385 S. Goliad Street timely and accurate information, we make no guarantees. The City of Rockwall makes no warranty, express or implied, including warranties of Rockwall, Texas 75087 merchantability and fitness for a particular purpose. Use of the information (P): (972) 771-7745 is the sole responsibility of the user. (W): www.rockwall.com Feet 220 0 55 110 330 440 LILLIAN ST AUSTIN SI **NASH ST** PARKS AVE S E MARGARET ST KERNODL NGLARK 66 Legend Z Subject Property 200 Foot Buffer E INTERURBAN ST **Notified Properties**

Case Number:H2025-006Case Name:Certificate of Appropriateness (COA)
for a High Contributing PropertyCase Type:HistoricZoning:Single-Family 7 (SF-7) DistrictCase Address:505 Williams Street



RICHARD HARRIS AND JUDY HARRIS FAMILY TRUST RICHARD AND JUDY HARRIS- TRUSTEES 210 GLENN AVENUE ROCKWALL, TX 75087

> RESIDENT 501 AUSTIN ST ROCKWALL, TX 75087

> RESIDENT 504 AUSTIN ST ROCKWALL, TX 75087

> RESIDENT 505 PARKS AVE ROCKWALL, TX 75087

UC RUBEN & EDITH CORTE DE 506 LILLIAN ST ROCKWALL, TX 75087

> DOROTIK DAVID W 509 PARKS AVE ROCKWALL, TX 75087

> RESIDENT 602 AUSTIN ST ROCKWALL, TX 75087

> DANIEL RODNEY 606 AUSTIN ST ROCKWALL, TX 75087

CAUBLE LINDA 301 S CLARK ST ROCKWALL, TX 75087

ROAN DOUGLAS RAY AND DEBORA J 501 WILLIAMS STREET ROCKWALL, TX 75087

> SUMBLIN BEN III ESTATE OF TONI YEAGER, GUARDIAN 504 PRESIDIO DR ROCKWALL, TX 75087

MCNEELY KEVIN AND ALLISON 505 WILLIAMS STREET ROCKWALL, TX 75087

YOUNG MOLLIE AND JAY CHANCE 507 PARKS AVENUE ROCKWALL, TX 75087

> RIDDELL CONNIE L 509 WILLIAMS ST ROCKWALL, TX 75087

PATRICIA EDWARDS REVOCABLE TRUST 602 WILLIAMS ST ROCKWALL, TX 75087

> WANAMAKER PARKS MDR LLC 708 AVALON DRIVE HEATH, TX 75032

RESIDENT 406 WILLIAMS ST ROCKWALL, TX 75087

RYAN GARY S AND CONSTANCE E 502 WILLIAMS ST ROCKWALL, TX 75087

CROW CAROL RICHARDSON 504 WILLIAMS ROCKWALL, TX 75087

> FOLEY MICHELLE 506 AUSTIN ST ROCKWALL, TX 75087

THOMISON JEREMY & JULIE JAMES 507 WILLIAMS STREET ROCKWALL, TX 75087

FRASIER MICHAEL H AND HEATHER C 510 WILLIAMS ROCKWALL, TX 75087

> LOFLAND JANA J 603 AUSTIN ST ROCKWALL, TX 75087

SHIPMAN CLAY 742 RIDGE HOLLOW RD HEATH, TX 75032

PUBLIC NOTICE

Property Owner and/or Resident of the City of Rockwall:

You are hereby notified that the Historic Preservation Advisory Board will consider the following application:

Case No. H2025-006: Certificate of Appropriateness (COA) for 505 Williams Street

Hold a public hearing to discuss and consider a request by Kevin McNeely for the approval of a <u>Certificate of Appropriateness (COA)</u> for Roof Replacement and Detached Garage for a High Contributing Property being a 0.27-acre parcel of land identified as Lot B, Block 12, F&M Addition, City of Rockwall, Rockwall County, Texas, situated within the Old Town Rockwall (OTR) Historic District, zoned Single-Family 7 (SF-7) District, addressed as 505 Williams Street, and take any action necessary.

For the purpose of considering the effects of such a request, the Historic Preservation Advisory Board will hold a public hearing on <u>Thursday, February 20, 2025 at</u> 6:00 PM. This hearing will be held in the City Council Chambers at City Hall, 385 S. Goliad Street.

As an interested property owner, you are invited to attend these meetings. If you prefer to express your thoughts in writing please return the form to:

Angelica Guevara Rockwall Planning and Zoning Dept. 385 S. Goliad Street Rockwall, TX 75087

You may also email your comments to the Planning Department at planning@rockwall.com. If you choose to email the Planning Department please include your name and address for identification purposes.

Your comments must be received by <u>Thursday, February 20, 2025 at 4:00 PM</u> to ensure they are included in the information provided to the Historic Preservation Advisory Board.

Sincerely,

Ryan Miller, AICP Director of Planning & Zoning

- · - PLEASE RETURN THE BELOW FORM - · - ·

Case No. H2025-006: Certificate of Appropriateness (COA) for 505 Williams Street

Please place a check mark on the appropriate line below:

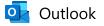
I am in favor of the request for the reasons listed below.

I am opposed to the request for the reasons listed below.

Name: Address:

Tex. Loc. Gov. Code, Sec. 211.006 (d) If a proposed change to a regulation or boundary is protested in accordance with this subsection, the proposed change must receive, in order to take effect, the affirmative vote of at least three-fourths of all members of the governing body. The protest must be written and signed by the owners of at least 20 percent of either: (1) the area of the lots or land covered by the proposed change; or (2) the area of the lots or land immediately adjoining the area covered by the proposed change and extending 200 feet from that area.

PLEASE SEE LOCATION MAP OF SUBJECT PROPERTY ON THE BACK OF THIS NOTICE



Re: Case H2025-008 ,H2025-006 and H2025 -009

From connie62ryan@yahoo.com <connie62ryan@yahoo.com> Date Wed 2/12/2025 3:25 PM

To planning@rockwall.com <planning@rockwall.com>

We would like to also add that we approve of H2025-007 Any questions please call Connie at 972-971-9078 Sent from my iPad > On Feb 12, 2025, at 3:21 PM, connie62ryan@yahoo.com wrote: > > Angelica, > > Gary and Connie Ryan > 502 Williams St. > Rockwall, TX 78087 > > We are in favor of cases H2025-008, H2025-006 and H2025-009 building permits > for a roof replacement,COA and a small matching grant for the McNeely's at 505 Williams St. Rockwall, TX 75087. > If you have any questions please feel free to call Connie at 972-971-9078 > > Thank you, > Gary and Connie Ryan > > Sent from my iPad CAUTION: This email originated from outside of the organization. Do not click links or open attachments unless you recognize the sender and know the content is safe. CAUTION: This email originated from outside of the organization. Do not click links or open attachments unless you recognize the sender and know the content is safe. Project Scope: Replacement of existing detached garage structure with 600 square foot metal garage building on slab. Due to the poor condition of the garage and roof, which has been deemed uninsurable, the current garage structure will be demolished along with a damaged storm shelter. A new metal detached garage structure will be installed in the rear of the property and placed on a concrete slab. The metal structure is wind and fire resistant and will have a longer life-span than a wood-framed structure.

The metal structure will have 10-foot-high walls, two roll-up garage doors, and a metal access door. The structure will be installed at least 10 feet from the rear property boundary and at least 6 feet from the side property boundary. Due to an existing City of Rockwall easement along the east property boundary, the location of the structure will be located approximately 12.5 feet from the existing fence. The total height of the structure will be less than 15 feet tall.

The structure will be located behind an existing privacy fence with only a small portion of the roof visible from the front of the property.

٠.

ROOF REPLACEMENT PROPOSAL

JAN 22, 2025





ALLISON MCNEELY

505 Williams St Rockwall, TX 75087





Tejas Roofworks is a Full Service Residential & **Commercial Roofing** Company

ROOFS BUILT TEJAS TOUGH

howdy@tejasroofworks.com 469.838.3527

Quote subtotal	\$20,689.77
Total	\$20,689.77

This Proposal Includes:

- Pull Permit (if applicable per city)

- Set Up of Property Protection System

- Complete Removal and Disposal of All Old Roofing Material

- Thorough Inspection and Replacement of Any Affected Decking

- Install New Synthetic Underlayment To Decking With 1" Cap Nails

- Install All New 1.5" x 1.5" Drip Edge

- Install Ice and Water Shield At All Roof-To-Wall Transitions and Valleys

- Install Starter Shingles at the Eave and Rake Edges of the Roof

- Install Chosen Shingles Using 6 Nails Per Shingle

- Install All New Ventilation Replacements, Color Matched To Shingle

- Install Bullet Boot Coverings to All Plumbing Vents, Color Matched To Shingle

- Install Chosen Hip and Ridge Cap Shingles

- Caulk and Seal All Penetrations

- Paint Vent Stacks, color Matched to Shingle

- Thorough Clean Up of Property, sweep yard with magnets


- File Directorii Warranty and Premium Savings Package for Client (if applicable)


- 10 Year Transferrable Workmanship Warranty from Tejas Roofworks

- Crews will maintain safety requirement at all times during the construction process









,

 \sim

HHM ID 21686 505 WILLIAMS ST



Oct 2016

Image ID 21700



Coordinates: 32.9337536, -96.4558411

Street name WILLIAMS

Exterior wall materials Horizontal wood board Stories 1

Street type ST

IDENTIFICATION

Parcel ID 16552 Street number 505

DESCRIPTION

Type Building - Residential - Single-Family House - Bungalow Stylistic influences Craftsman

ROOF

Roof shape Cross-gabled Roof materials Pressed tin Number of chimneys 2

DOORS AND WINDOWS

Door types 2 Single door primary entrances Window types Double-hung

PORCH

Porch type Partial width Porch roof type Inset

HISTORY

Year built Ca. 1925 Source for year built Sanborn map

INTEGRITY

Alterations Doors replaced

RECOMMENDATIONS

designations	Recommended individually eligible for the NRHP, Recommended contributing to a NRHP district
Recommended local designations	Recommended eligible as a local landmark, Recommended contributing to a local historic district

PRIOR DESIGNATIONS

Prior local designations High Contributing

Chimney locations Central, External, Internal, Side Chimney materials Brick

Window materials Wood

Porch support type Brick piers, Tapered box columns

Historic name

Priority ranking High

HHM ID 21686 505 WILLIAMS ST

IMAGES



Oct 2016

Image ID 21700



Oct 2016

Image ID 21701







CITY OF ROCKWALL

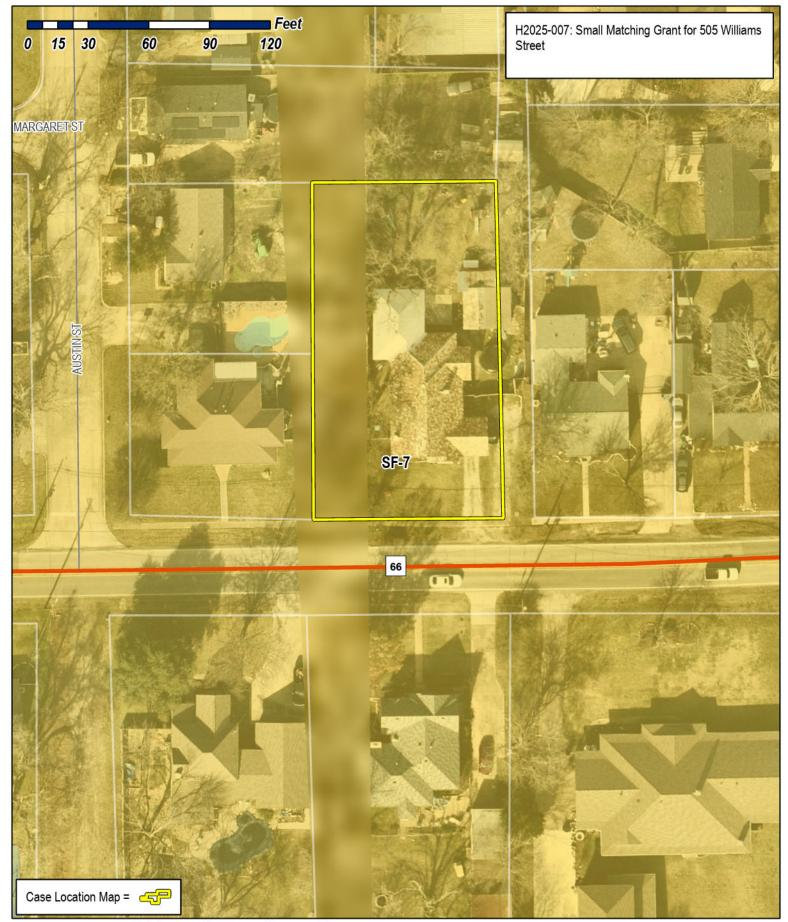
HISTORIC PRESERVATION ADVISORY BOARD MEMORANDUM

PLANNING AND ZONING DEPARTMENT 385 S. GOLIAD STREET • ROCKWALL, TX 75087 PHONE: (972) 771-7745 • EMAIL: PLANNING@ROCKWALL.COM

TO:	Historic Preservation Advisory Board
DATE:	February 20, 2025
APPLICANT:	Kevin McNeely
CASE NUMBER:	H2025-007; Small Matching Grant for 505 Williams Street

On January 31, 2025, staff received an application for a Certificate of Appropriateness (COA) [i.e. Case No. H2025-006], two (2) Building Permit Fee Waivers [i.e. Case No. H2025-008 & H2025-009] and a Small Matching Grant from the property owner -- Kevin McNeely -- for the purpose of replacing the existing roof on a High Contributing Property, demolishing an existing detached garage, and constructing a new detached garage on the subject property at 505 Williams Street. The Small Matching Grant application, however, is only associated with the roof replacement for the High Contributing Property. According to Section 08, Small Matching Grants, of Article 11, Development Applications and Review Procedures, of the Unified Development Code (UDC), residential properties located within the Old Town Rockwall (OTR) Historic District or the Southside Residential Neighborhood Overlay (SRO) District that are Contributing (i.e. High, Medium, or Low Contributing) or Landmarked Properties are eligible for matching funds up to \$1,000.00. In this case, the subject property is located within the Old Town Rockwall (OTR) District and is classified as a High Contributing Property. According to Section 08, Small Matching Grants, of Article 11, Development Applications and Review Procedures, of the Unified Development Code (UDC), "(t)he Small Matching Grants Program was established for eligible properties located within the City's Historic Districts for the purpose of encouraging small improvements and beautification projects." The proposed project includes improvements that will be visible from the street (i.e. replacement of the existing roof) and -- based on the applicant's scope of work --, the proposed roof replacement does appear to meet the intent of the program. The total valuation of the project provided by the applicant is \$22,000.00, and would be qualified for a Small Matching Grant of up to \$1,000.00; however, approval of this request is a discretionary decision for the Historic Preservation Advisory Board (HPAB). As of October 1, 2024, the Historic Preservation Advisory Board (HPAB) has not approved any Small Matching Grants for FY2025. Should this request be approved, the Small Matching Grants Fund would be reduced to \$4,000.00.

	BOARD City of Roc	nd Zoning Department	ON /	ADVISORY	<u>NOTE:</u> THE APPLICA THE CITY UNTIL THE DIRECTOR OF DATE	E NUMBER: ATION IS NOT CONSIDERED ACCEPTED BY E PLANNING DIRECTOR HAS SIGNED BELOW.
APPLICATION: CERTIFICATE OF J CERTIFICATE OF J CONTINUED OF CONTINUED SMALL MATCHING SPECIAL DISTRICTS OLD TOWN ROCK PLANNED DEVELO SOUTHSIDE RESII DOWNTOWN (DT)	K EVALUATION & DE WAIVER & REDUCT GRANT APPLICATIO (SELECT APPLICABLE): WALL HISTORIC (OTI OPMENT DISTRICT 50 DENTIAL NEIGHBORI	ŚIGNÁTION ION PROGRAM DN R) DISTRICT		LANDMARKED Diffigh Contrie Di Medium Cont Di Low Contrib Di Non-Contrib	BUTING PROPERTY IRIBUTING PROPERTY BUTING PROPERTY BUTING PROPERTY USE OF THE SUBJECT	, ,
PROPERTY INF	ORMATION (PL	EASE PRINT]				10 M
ADDRESS	505 W	ILCIAMS ST.				
SUBDIVISION	FEM A	DOITION			LOT	B BLOCK 12
OWNER/APPLIC	ANT/AGENT	NFORMATION [PLEASE PR	NINT/CH	ECK THE PRIMARY COM	TACT/ORIGINAL SIG	VATURES ARE REQUIRED]
		RIMARY CONTACT? 🕅 YES 🔲 I				
CHECK THIS BO	X IF OWNER AND	APPLICANT ARE THE SAME.			Y:	
OWNER(S) NAME	KEVIN M	CNEELY		APPLICANT(S) NAM	E	
ADDRESS	505 WIL	LIAMS ST.		ADDRES	S	
	ROCKWAL	L,TX				
PHONE	972-800-	0805		PHON	E	
E-MAIL	Kevinme 4	13@gmail.com		E-MAI	L	
SCOPE OF WOR	RK/REASON F	OR EVALUATION REQU	JEST	[PLEASE PRINT]		
CONSTRUCTION TYPE		EXTERIOR ALTERATION		EW CONSTRUCTION		
				THER, SPECIFY:		
ESTIMATED COST OF	CONSTRUCTION/DE	MOLITION OF THE PROJECT (IF AI	PPLICAI	BLE): \$ 29,	000	
FOR LOCAL LANDMAR	RK EVALUATION & D ENT CONDITIONS, ST	ESIGNATION REQUESTS INDICAT TATUS, CURRENT OR PAST USE(S)	'E ANY	ADDITIONAL INFORMAT	ION YOU MAY HAVE	ORK THAT WILL BE PERFORMED ON SITE. CONCERNING THE PROPERTY, HISTORY, OF THE INTERIOR AND EXTERIOR OF THE
REPLACE	GUSTING	DETACHED GARAG	ć	WITH 600	saume F	DOT METAL
GARAGE	ON SLAB					
I ACKNOWLEDGE T MY KNOWLEDGE. FOR THIS CASE TO	HAT I HAVE READ FURTHERMORE, I BE APPROVED.	MENT IORIGINAL SIGNATURE THIS APPLICATION AND THA UNDERSTAND THAT IT IS NE	T ALL	INFORMATION CONT	AINED HEREIN IS T EPRESENTATIVE TO	RUE AND CORRECT TO THE BEST OF D BE PRESENT AT A PUBLIC HEARING
OWNER'S SIGNATI	JRE Kon	Ma	-	APPLICANT'S SIGN	ATURE	
HISTORIC PRESE	RVATION ADVISOR	Y BOARD APPLICATION . CITY OF	ROCK	WALL + 385 SOUTH GO	LIAD STREET + ROCK	NALL TR 75087 • 10 19721 221.2245





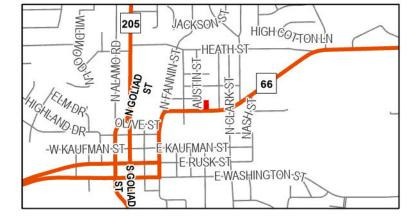
City of Rockwall Planning & Zoning Department 385 S. Goliad Street Rockwall, Texas 75087 (P): (972) 771-7745 (W): www.rockwall.com

The City of Rockwall GIS maps are continually under development and therefore subject to change without notice. While we endeavor to provide timely and accurate information, we make no guarantees. The City of Rockwall makes no warranty, express or implied, including warranties of merchantability and fitness for a particular purpose. Use of the information is the sole responsibility of the user.



City of Rockwall The City of Rockwall GIS maps are continually under development and therefore subject to change without notice. While we endeavor to provide Planning & Zoning Department 385 S. Goliad Street timely and accurate information, we make no guarantees. The City of Rockwall makes no warranty, express or implied, including warranties of Rockwall, Texas 75087 merchantability and fitness for a particular purpose. Use of the information (P): (972) 771-7745 (W): www.rockwall.com is the sole responsibility of the user. ı Feet 220 0 55 110 330 440 LILLIAN ST AUSTIN S NASH ST PARKS AVE KERNODLE MARGARET ST NGLARK 66 Legend Z Subject Property 200 Foot Buffer E INTERURBAN ST **Notified Properties**

Case Number:H2025-007Case Name:Small Matching Grant for a High
Contributing PropertyCase Type:HistoricZoning:Single-Family 7 (SF-7) District
505 Williams Street



Date Saved: 1/31/2025 For Questions on this Case Call: (972) 771-7745 RICHARD HARRIS AND JUDY HARRIS FAMILY TRUST RICHARD AND JUDY HARRIS- TRUSTEES 210 GLENN AVENUE ROCKWALL, TX 75087

> RESIDENT 501 AUSTIN ST ROCKWALL, TX 75087

> RESIDENT 504 AUSTIN ST ROCKWALL, TX 75087

> RESIDENT 505 PARKS AVE ROCKWALL, TX 75087

UC RUBEN & EDITH CORTE DE 506 LILLIAN ST ROCKWALL, TX 75087

> DOROTIK DAVID W 509 PARKS AVE ROCKWALL, TX 75087

> RESIDENT 602 AUSTIN ST ROCKWALL, TX 75087

> DANIEL RODNEY 606 AUSTIN ST ROCKWALL, TX 75087

CAUBLE LINDA 301 S CLARK ST ROCKWALL, TX 75087

ROAN DOUGLAS RAY AND DEBORA J 501 WILLIAMS STREET ROCKWALL, TX 75087

> SUMBLIN BEN III ESTATE OF TONI YEAGER, GUARDIAN 504 PRESIDIO DR ROCKWALL, TX 75087

MCNEELY KEVIN AND ALLISON 505 WILLIAMS STREET ROCKWALL, TX 75087

YOUNG MOLLIE AND JAY CHANCE 507 PARKS AVENUE ROCKWALL, TX 75087

> RIDDELL CONNIE L 509 WILLIAMS ST ROCKWALL, TX 75087

PATRICIA EDWARDS REVOCABLE TRUST 602 WILLIAMS ST ROCKWALL, TX 75087

> WANAMAKER PARKS MDR LLC 708 AVALON DRIVE HEATH, TX 75032

RESIDENT 406 WILLIAMS ST ROCKWALL, TX 75087

RYAN GARY S AND CONSTANCE E 502 WILLIAMS ST ROCKWALL, TX 75087

CROW CAROL RICHARDSON 504 WILLIAMS ROCKWALL, TX 75087

> FOLEY MICHELLE 506 AUSTIN ST ROCKWALL, TX 75087

THOMISON JEREMY & JULIE JAMES 507 WILLIAMS STREET ROCKWALL, TX 75087

FRASIER MICHAEL H AND HEATHER C 510 WILLIAMS ROCKWALL, TX 75087

> LOFLAND JANA J 603 AUSTIN ST ROCKWALL, TX 75087

SHIPMAN CLAY 742 RIDGE HOLLOW RD HEATH, TX 75032

PUBLIC NOTICE

Property Owner and/or Resident of the City of Rockwall:

You are hereby notified that the Historic Preservation Advisory Board will consider the following application:

Case No. H2025-007: Small Matching Grant for 505 Williams Street

Hold a public hearing to discuss and consider a request by Kevin McNeely for the approval of a <u>Small Matching Grant</u> for a Roof Replacement for a High Contributing Property being a 0.27-acre parcel of land identified as Lot B, Block 12, F&M Addition, City of Rockwall, Rockwall County, Texas, situated within the Old Town Rockwall (OTR) Historic District, zoned Single-Family 7 (SF-7) District, addressed as 505 Williams Street, and take any action necessary.

For the purpose of considering the effects of such a request, the Historic Preservation Advisory Board will hold a public hearing on <u>Thursday, February 20, 2025 at</u> 6:00 PM. This hearing will be held in the City Council Chambers at City Hall, 385 S. Goliad Street.

As an interested property owner, you are invited to attend these meetings. If you prefer to express your thoughts in writing please return the form to:

Angelica Guevara Rockwall Planning and Zoning Dept. 385 S. Goliad Street Rockwall, TX 75087

You may also email your comments to the Planning Department at planning@rockwall.com. If you choose to email the Planning Department please include your name and address for identification purposes.

Your comments must be received by <u>Thursday, February 20, 2025 at 4:00 PM</u> to ensure they are included in the information provided to the Historic Preservation Advisory Board.

Sincerely,

Ryan Miller, AICP Director of Planning & Zoning

- - PLEASE RETURN THE BELOW FORM

Case No. H2025-007: Small Matching Grant for 505 Williams Street

Please place a check mark on the appropriate line below:

I am in favor of the request for the reasons listed below.


I am opposed to the request for the reasons listed below.

Name:

Address:

Tex. Loc. Gov. Code, Sec. 211.006 (d) If a proposed change to a regulation or boundary is protested in accordance with this subsection, the proposed change must receive, in order to take effect, the affirmative vote of at least three-fourths of all members of the governing body. The protest must be written and signed by the owners of at least 20 percent of either: (1) the area of the lots or land covered by the proposed change; or (2) the area of the lots or land immediately adjoining the area covered by the proposed change and extending 200 feet from that area.

PLEASE SEE LOCATION MAP OF SUBJECT PROPERTY ON THE BACK OF THIS NOTICE



Re: Case H2025-008 ,H2025-006 and H2025 -009

From connie62ryan@yahoo.com <connie62ryan@yahoo.com> Date Wed 2/12/2025 3:25 PM

To planning@rockwall.com <planning@rockwall.com>

We would like to also add that we approve of H2025-007 Any questions please call Connie at 972-971-9078 Sent from my iPad > On Feb 12, 2025, at 3:21 PM, connie62ryan@yahoo.com wrote: > > Angelica, > > Gary and Connie Ryan > 502 Williams St. > Rockwall, TX 78087 > > We are in favor of cases H2025-008, H2025-006 and H2025-009 building permits > for a roof replacement,COA and a small matching grant for the McNeely's at 505 Williams St. Rockwall, TX 75087. > If you have any questions please feel free to call Connie at 972-971-9078 > > Thank you, > Gary and Connie Ryan > > Sent from my iPad CAUTION: This email originated from outside of the organization. Do not click links or open attachments unless you recognize the sender and know the content is safe. CAUTION: This email originated from outside of the organization. Do not click links or open attachments unless you recognize the sender and know the content is safe. Project Scope: Replacement of existing detached garage structure with 600 square foot metal garage building on slab. Due to the poor condition of the garage and roof, which has been deemed uninsurable, the current garage structure will be demolished along with a damaged storm shelter. A new metal detached garage structure will be installed in the rear of the property and placed on a concrete slab. The metal structure is wind and fire resistant and will have a longer life-span than a wood-framed structure.

The metal structure will have 10-foot-high walls, two roll-up garage doors, and a metal access door. The structure will be installed at least 10 feet from the rear property boundary and at least 6 feet from the side property boundary. Due to an existing City of Rockwall easement along the east property boundary, the location of the structure will be located approximately 12.5 feet from the existing fence. The total height of the structure will be less than 15 feet tall.

The structure will be located behind an existing privacy fence with only a small portion of the roof visible from the front of the property.

٠.

ROOF REPLACEMENT PROPOSAL

JAN 22, 2025





ALLISON MCNEELY

505 Williams St Rockwall, TX 75087





Tejas Roofworks is a Full Service Residential & **Commercial Roofing** Company

ROOFS BUILT TEJAS TOUGH

howdy@tejasroofworks.com 469.838.3527

Quote subtotal	\$20,689.77
Total	\$20,689.77

This Proposal Includes:

- Pull Permit (if applicable per city)

- Set Up of Property Protection System

- Complete Removal and Disposal of All Old Roofing Material

- Thorough Inspection and Replacement of Any Affected Decking

- Install New Synthetic Underlayment To Decking With 1" Cap Nails

- Install All New 1.5" x 1.5" Drip Edge

- Install Ice and Water Shield At All Roof-To-Wall Transitions and Valleys

- Install Starter Shingles at the Eave and Rake Edges of the Roof

- Install Chosen Shingles Using 6 Nails Per Shingle

- Install All New Ventilation Replacements, Color Matched To Shingle

- Install Bullet Boot Coverings to All Plumbing Vents, Color Matched To Shingle

- Install Chosen Hip and Ridge Cap Shingles

- Caulk and Seal All Penetrations

- Paint Vent Stacks, color Matched to Shingle

- Thorough Clean Up of Property, sweep yard with magnets


- File Directorii Warranty and Premium Savings Package for Client (if applicable)


- 10 Year Transferrable Workmanship Warranty from Tejas Roofworks

- Crews will maintain safety requirement at all times during the construction process









,

 \sim

HHM ID 21686 505 WILLIAMS ST



Oct 2016

Image ID 21700



Coordinates: 32.9337536, -96.4558411

Street name WILLIAMS

Exterior wall materials Horizontal wood board Stories 1

Street type ST

IDENTIFICATION

Parcel ID 16552 Street number 505

DESCRIPTION

Type Building - Residential - Single-Family House - Bungalow Stylistic influences Craftsman

ROOF

Roof shape Cross-gabled Roof materials Pressed tin Number of chimneys 2

DOORS AND WINDOWS

Door types 2 Single door primary entrances Window types Double-hung

PORCH

Porch type Partial width Porch roof type Inset

HISTORY

Year built Ca. 1925 Source for year built Sanborn map

INTEGRITY

Alterations Doors replaced

RECOMMENDATIONS

Recommended NRHP designations	Recommended individually eligible for the NRHP, Recommended contributing to a NRHP district
designations	Recommended eligible as a local landmark, Recommended contributing to a local historic district

PRIOR DESIGNATIONS

Prior local designations High Contributing

Chimney locations Central, External, Internal, Side Chimney materials Brick

Window materials Wood

Porch support type Brick piers, Tapered box columns

Historic name

Priority ranking High

HHM ID 21686 505 WILLIAMS ST

IMAGES



Oct 2016

Image ID 21700



Oct 2016

Image ID 21701







CITY OF ROCKWALL

HISTORIC PRESERVATION ADVISORY BOARD CASE MEMO

PLANNING AND ZONING DEPARTMENT 385 S. GOLIAD STREET • ROCKWALL, TX 75087 PHONE: (972) 771-7745 • EMAIL: PLANNING@ROCKWALL.COM

TO:	Historic Preservation Advisory Board
DATE:	February 20, 2025
APPLICANT:	Kevin McNeely
CASE NUMBER:	H2025-008; Building Permit Fee Waiver for 505 Williams Street

The applicant -- *Kevin McNeely*-- is requesting the approval of a *Building Permit Fee Waiver* for replacing the existing metal roof with a composite shingle roof. This request is being proposed in tandem with a Certificate of Appropriateness (COA) [*i.e. Case No. H2025-006*], a Small Matching Grant [*i.e. Case No. H2025-007*], and another Building Permit Fee Waiver [*i.e. Case No. H2025-009*]. On March 21, 2016, the City Council approved *Resolution No. 16-08* establishing the *Building Permit Fee Waiver Program* to provide an incentive for the <u>rehabilitation</u> or <u>restoration</u> of historic structures and other properties in certain areas of the City. For a residential property to be eligible for the *Building Permit Fee Waiver Program*, the property must be located within the Old Town Rockwall (OTR) Historic District or the Southside Residential Neighborhood Overlay (SRO) District and involve a minimum investment of \$5,000.00 *for a rehabilitation or restoration project*. Properties classified as *Contributing (i.e. High, Medium, or Low Contributing*) shall be eligible for a full waiver of building permit fees and properties classified as *Non-Contributing* shall be eligible for a reduction in permit fees of up to 50.00%. The applicant has provided a scope of work and a valuation of \$22,000 for the replacement of the roof. Based on the property's designation as <u>High Contributing</u>, the building permit fees for this project is as follows:

PERMIT	FEE	
ROOFING	\$ 75.00	

Should the Historic Preservation Advisory Board (HPAB) approve the request, the total *Building Permit Fee Waiver* request would be for \$75.00. Staff should note that requests for *Building Permit Fee Waivers* are discretionary decisions for the Historic Preservation Advisory Board (HPAB), and -- *in this case* -- the proposed project is for the <u>rehabilitation</u> and <u>restoration</u> of the roof on the *High Contributing Property*. Based on this the applicant's request <u>does</u> appear to meet the intent of the program. Should the Historic Preservation Advisory Board (HPAB) have any questions concerning the applicant's request, staff and the applicant will be present at the <u>February 20, 2025</u> meeting.

	BOARE City of Roc	nd Zoning Department	ON /	ADVISORY	<u>NOTE:</u> THE APPLICA THE CITY UNTIL THE DIRECTOR OF DATE	E NUMBER: ATION IS NOT CONSIDERED ACCEPTED BY E PLANNING DIRECTOR HAS SIGNED BELOW.
APPLICATION: CERTIFICATE OF LOCAL LANDMAR SUILDING PERMIT SMALL MATCHING SPECIAL DISTRICTS OLD TOWN ROCK PLANNED DEVELO SOUTHSIDE RESII DOWNTOWN (DT)	K EVALUATION & DE WAIVER & REDUCT GRANT APPLICATIO (SELECT APPLICABLE): WALL HISTORIC (OTI OPMENT DISTRICT 50 DENTIAL NEIGHBORI	ŚIGNÁTION ION PROGRAM DN R) DISTRICT		LANDMARKED Diffigh Contrie Di Medium Cont Di Low Contrib Di Non-Contrib	Buting Property Tributing Property Buting Property Buting Property Buting Property USE OF THE SUBJECT	, ,
PROPERTY INF	ORMATION [PL	EASE PRINT]				
ADDRESS	505 W	ILLIAMS ST.				
SUBDIVISION	FEM A	DOITION			LOT	B BLOCK 12
OWNER/APPLIC	ANT/AGENT	NFORMATION [PLEASE PR	NINT/CH	ECK THE PRIMARY COM	TACT/ORIGINAL SIG	VATURES ARE REQUIRED}
		RIMARY CONTACT? 🕅 YES 🔲 I				
CHECK THIS BO	X IF OWNER AND	APPLICANT ARE THE SAME.			<i>/</i> :	
OWNER(S) NAME	KEVIN M	CHEELY		APPLICANT(S) NAM	E	
ADDRESS	505 WIL	LIAMS ST.		ADDRES	S	
	ROCKWAL	L,TX				
PHONE	972-800-	0805		PHON	E	
E-MAIL	Kevinme 4	13@gmail.com		E-MAI	L	
SCOPE OF WOR	RK/REASON F	OR EVALUATION REQU	JEST	[PLEASE PRINT]		
CONSTRUCTION TYPE		EXTERIOR ALTERATION		EW CONSTRUCTION		
				THER, SPECIFY:		
ESTIMATED COST OF	CONSTRUCTION/DE	MOLITION OF THE PROJECT (IF AI	PPLICAI	BLE): \$ 29,	000	
FOR LOCAL LANDMAR	RK EVALUATION & D ENT CONDITIONS, ST	ESIGNATION REQUESTS INDICAT TATUS, CURRENT OR PAST USE(S)	'E ANY	HEET OF PAPER, DESCR ADDITIONAL INFORMAT	RIBE IN DETAIL THE W	ORK THAT WILL BE PERFORMED ON SITE. CONCERNING THE PROPERTY, HISTORY, OF THE INTERIOR AND EXTERIOR OF THE
REPLACE	EXISTING	DETACHED GARAG	ć	W1717 600	saume f	DOT METAL
GARAGE	ON SLAB					
I ACKNOWLEDGE T MY KNOWLEDGE. FOR THIS CASE TO	HAT I HAVE READ FURTHERMORE, I BE APPROVED.	UNDERSTAND THAT IT IS NE	T ALL	INFORMATION CONT	AINED HEREIN IS T EPRESENTATIVE T	RUE AND CORRECT TO THE BEST OF D BE PRESENT AT A PUBLIC HEARING
OWNER'S SIGNATI	URE Kin	m	-	APPLICANT'S SIGN	ATURE	
HISTORIC PRESE	RVATION ADVISOR	Y BOARD APPLICATION . CITY OF	ROCK	WALL • 385 SOUTH GO	LIAD STREET + ROCK	NALL TR 75087 • 191 19721 771.7745





City of Rockwall Planning & Zoning Department 385 S. Goliad Street Rockwall, Texas 75087 (P): (972) 771-7745

(W): www.rockwall.com

The City of Rockwall GIS maps are continually under development and therefore subject to change without notice. While we endeavor to provide timely and accurate information, we make no guarantees. The City of Rockwall makes no warranty, express or implied, including warranties of merchantability and fitness for a particular purpose. Use of the information is the sole responsibility of the user.



City of Rockwall Planning & Zoning Department 385 S. Goliad Street The City of Rockwall GIS maps are continually under development and therefore subject to change without notice. While we endeavor to provide timely and accurate information, we make no guarantees. The City of Rockwall makes no warranty, express or implied, including warranties of Rockwall, Texas 75087 merchantability and fitness for a particular purpose. Use of the information (P): (972) 771-7745 (W): www.rockwall.com is the sole responsibility of the user. ı Feet 55 0 110 220 330 440 LILLIAN ST **AUSTIN ST NASH ST** PARKS AVE KERNODLEST MARGARET ST N CLARK 66 Legend Z Subject Property E INTERURBAN ST 200 Foot Buffer Notified Properties

Case Number:	H2025-008
Case Name:	Building Permit Fee Waiver for a
	High Contributing Property
Case Type:	Historic
Zoning:	Single-Family 7 (SF-7) District
Case Address:	505 Williams Street



Date Saved: 2/3/2025 For Questions on this Case Call: (972) 771-7745 RICHARD HARRIS AND JUDY HARRIS FAMILY TRUST RICHARD AND JUDY HARRIS- TRUSTEES 210 GLENN AVENUE ROCKWALL, TX 75087

> RESIDENT 501 AUSTIN ST ROCKWALL, TX 75087

> RESIDENT 504 AUSTIN ST ROCKWALL, TX 75087

> RESIDENT 505 PARKS AVE ROCKWALL, TX 75087

UC RUBEN & EDITH CORTE DE 506 LILLIAN ST ROCKWALL, TX 75087

> DOROTIK DAVID W 509 PARKS AVE ROCKWALL, TX 75087

> RESIDENT 602 AUSTIN ST ROCKWALL, TX 75087

> DANIEL RODNEY 606 AUSTIN ST ROCKWALL, TX 75087

CAUBLE LINDA 301 S CLARK ST ROCKWALL, TX 75087

ROAN DOUGLAS RAY AND DEBORA J 501 WILLIAMS STREET ROCKWALL, TX 75087

> SUMBLIN BEN III ESTATE OF TONI YEAGER, GUARDIAN 504 PRESIDIO DR ROCKWALL, TX 75087

MCNEELY KEVIN AND ALLISON 505 WILLIAMS STREET ROCKWALL, TX 75087

YOUNG MOLLIE AND JAY CHANCE 507 PARKS AVENUE ROCKWALL, TX 75087

> RIDDELL CONNIE L 509 WILLIAMS ST ROCKWALL, TX 75087

PATRICIA EDWARDS REVOCABLE TRUST 602 WILLIAMS ST ROCKWALL, TX 75087

> WANAMAKER PARKS MDR LLC 708 AVALON DRIVE HEATH, TX 75032

RESIDENT 406 WILLIAMS ST ROCKWALL, TX 75087

RYAN GARY S AND CONSTANCE E 502 WILLIAMS ST ROCKWALL, TX 75087

CROW CAROL RICHARDSON 504 WILLIAMS ROCKWALL, TX 75087

> FOLEY MICHELLE 506 AUSTIN ST ROCKWALL, TX 75087

THOMISON JEREMY & JULIE JAMES 507 WILLIAMS STREET ROCKWALL, TX 75087

FRASIER MICHAEL H AND HEATHER C 510 WILLIAMS ROCKWALL, TX 75087

> LOFLAND JANA J 603 AUSTIN ST ROCKWALL, TX 75087

SHIPMAN CLAY 742 RIDGE HOLLOW RD HEATH, TX 75032

PUBLIC NOTICE

Property Owner and/or Resident of the City of Rockwall:

You are hereby notified that the Historic Preservation Advisory Board will consider the following application:

Case No. H2025-008: Building Permit Fee Waiver for Roof Replacement at 505 Williams Street

Hold a public hearing to discuss and consider a request by Kevin McNeely for the approval of a <u>Building Permit Fee Waiver</u> for a Roof Replacement for a High Contributing Property being a 0.27-acre parcel of land identified as Lot B, Block 12, F&M Addition, City of Rockwall, Rockwall County, Texas, situated within the Old Town Rockwall (OTR) Historic District, zoned Single-Family 7 (SF-7) District, addressed as 505 Williams Street, and take any action necessary.

For the purpose of considering the effects of such a request, the Historic Preservation Advisory Board will hold a public hearing on <u>Thursday, February 20, 2025 at</u> 6:00 PM. This hearing will be held in the City Council Chambers at City Hall, 385 S. Goliad Street.

As an interested property owner, you are invited to attend these meetings. If you prefer to express your thoughts in writing please return the form to:

Angelica Guevara Rockwall Planning and Zoning Dept. 385 S. Goliad Street Rockwall, TX 75087

You may also email your comments to the Planning Department at planning@rockwall.com. If you choose to email the Planning Department please include your name and address for identification purposes.

Your comments must be received by <u>Thursday, February 20, 2025 at 4:00 PM</u> to ensure they are included in the information provided to the Historic Preservation Advisory Board.

Sincerely,

Ryan Miller, AICP Director of Planning & Zoning

- - PLEASE RETURN THE BELOW FORM

Case No. H2025-008: Building Permit Fee Waiver for Roof Replacement at 505 Williams Street

Please place a check mark on the appropriate line below:

I am in favor of the request for the reasons listed below.


I am opposed to the request for the reasons listed below.

Name:

Address:

Tex. Loc. Gov. Code, Sec. 211.006 (d) If a proposed change to a regulation or boundary is protested in accordance with this subsection, the proposed change must receive, in order to take effect, the affirmative vote of at least three-fourths of all members of the governing body. The protest must be written and signed by the owners of at least 20 percent of either: (1) the area of the lots or land covered by the proposed change; or (2) the area of the lots or land immediately adjoining the area covered by the proposed change and extending 200 feet from that area.

PLEASE SEE LOCATION MAP OF SUBJECT PROPERTY ON THE BACK OF THIS NOTICE



Re: Case H2025-008 ,H2025-006 and H2025 -009

From connie62ryan@yahoo.com <connie62ryan@yahoo.com> Date Wed 2/12/2025 3:25 PM

To planning@rockwall.com <planning@rockwall.com>

We would like to also add that we approve of H2025-007 Any questions please call Connie at 972-971-9078 Sent from my iPad > On Feb 12, 2025, at 3:21 PM, connie62ryan@yahoo.com wrote: > > Angelica, > > Gary and Connie Ryan > 502 Williams St. > Rockwall, TX 78087 > > We are in favor of cases H2025-008, H2025-006 and H2025-009 building permits > for a roof replacement,COA and a small matching grant for the McNeely's at 505 Williams St. Rockwall, TX 75087. > If you have any questions please feel free to call Connie at 972-971-9078 > > Thank you, > Gary and Connie Ryan > > Sent from my iPad CAUTION: This email originated from outside of the organization. Do not click links or open attachments unless you recognize the sender and know the content is safe. CAUTION: This email originated from outside of the organization. Do not click links or open attachments unless you recognize the sender and know the content is safe. Project Scope: Replacement of existing detached garage structure with 600 square foot metal garage building on slab. Due to the poor condition of the garage and roof, which has been deemed uninsurable, the current garage structure will be demolished along with a damaged storm shelter. A new metal detached garage structure will be installed in the rear of the property and placed on a concrete slab. The metal structure is wind and fire resistant and will have a longer life-span than a wood-framed structure.

The metal structure will have 10-foot-high walls, two roll-up garage doors, and a metal access door. The structure will be installed at least 10 feet from the rear property boundary and at least 6 feet from the side property boundary. Due to an existing City of Rockwall easement along the east property boundary, the location of the structure will be located approximately 12.5 feet from the existing fence. The total height of the structure will be less than 15 feet tall.

The structure will be located behind an existing privacy fence with only a small portion of the roof visible from the front of the property.

٠.

ROOF REPLACEMENT PROPOSAL

JAN 22, 2025





ALLISON MCNEELY

505 Williams St Rockwall, TX 75087





Tejas Roofworks is a Full Service Residential & **Commercial Roofing** Company

ROOFS BUILT TEJAS TOUGH

howdy@tejasroofworks.com 469.838.3527

Quote subtotal	\$20,689.77
Total	\$20,689.77

This Proposal Includes:

- Pull Permit (if applicable per city)

- Set Up of Property Protection System

- Complete Removal and Disposal of All Old Roofing Material

- Thorough Inspection and Replacement of Any Affected Decking

- Install New Synthetic Underlayment To Decking With 1" Cap Nails

- Install All New 1.5" x 1.5" Drip Edge

- Install Ice and Water Shield At All Roof-To-Wall Transitions and Valleys

- Install Starter Shingles at the Eave and Rake Edges of the Roof

- Install Chosen Shingles Using 6 Nails Per Shingle

- Install All New Ventilation Replacements, Color Matched To Shingle

- Install Bullet Boot Coverings to All Plumbing Vents, Color Matched To Shingle

- Install Chosen Hip and Ridge Cap Shingles

- Caulk and Seal All Penetrations

- Paint Vent Stacks, color Matched to Shingle

- Thorough Clean Up of Property, sweep yard with magnets


- File Directorii Warranty and Premium Savings Package for Client (if applicable)

- 10 Year Transferrable Workmanship Warranty from Tejas Roofworks

- Crews will maintain safety requirement at all times during the construction process







,

 \sim

HHM ID 21686 505 WILLIAMS ST



Oct 2016

Image ID 21700



Coordinates: 32.9337536, -96.4558411

Street name WILLIAMS

Exterior wall materials Horizontal wood board Stories 1

Street type ST

IDENTIFICATION

Parcel ID 16552 Street number 505

DESCRIPTION

Type Building - Residential - Single-Family House - Bungalow Stylistic influences Craftsman

ROOF

Roof shape Cross-gabled Roof materials Pressed tin Number of chimneys 2

DOORS AND WINDOWS

Door types 2 Single door primary entrances Window types Double-hung

PORCH

Porch type Partial width Porch roof type Inset

HISTORY

Year built Ca. 1925 Source for year built Sanborn map

INTEGRITY

Alterations Doors replaced

RECOMMENDATIONS

designations	Recommended individually eligible for the NRHP, Recommended contributing to a NRHP district
Recommended local designations	Recommended eligible as a local landmark, Recommended contributing to a local historic district

PRIOR DESIGNATIONS

Prior local designations High Contributing

Chimney locations Central, External, Internal, Side Chimney materials Brick

Window materials Wood

Porch support type Brick piers, Tapered box columns

Historic name

Priority ranking High

HHM ID 21686 505 WILLIAMS ST

IMAGES



Oct 2016

Image ID 21700



Oct 2016

Image ID 21701







CITY OF ROCKWALL

HISTORIC PRESERVATION ADVISORY BOARD CASE MEMO

PLANNING AND ZONING DEPARTMENT 385 S. GOLIAD STREET • ROCKWALL, TX 75087 PHONE: (972) 771-7745 • EMAIL: PLANNING@ROCKWALL.COM

TO:	Historic Preservation Advisory Board
DATE:	February 20, 2025
APPLICANT:	Kevin McNeely
CASE NUMBER:	H2025-009; Building Permit Fee Waiver for 505 Williams Street

The applicant -- *Kevin McNeely* -- is requesting the approval of a *Building Permit Fee Waiver* in order to replace the existing detached garage with a 600 SF metal garage on a concrete slab. This request is being proposed in tandem with a Certificate of Appropriateness (COA) [*i.e. Case No. H2025-006*], a Small Matching Grant [*i.e. Case No. H2025-007*], and another Building Permit Fee Waiver [*i.e. Case No. H2025-008*]. On March 21, 2016, the City Council approved *Resolution No. 16-08* establishing the *Building Permit Fee Waiver Program* to provide an incentive for the <u>rehabilitation</u> or <u>restoration</u> of historic structures and other properties in certain areas of the City. For a residential property to be eligible for the *Building Permit Fee Waiver Program*, the property must be located within the Old Town Rockwall (OTR) Historic District or the Southside Residential Neighborhood Overlay (SRO) District and involve a minimum investment of \$5,000.00 *for a rehabilitation or restoration project*. Properties classified as *Contributing* (*i.e. High, Medium, or Low Contributing*) shall be eligible for a full waiver of building permit fees and properties classified as *Non-Contributing* shall be eligible for a reduction in permit fees of up to 50.00%. The applicant has provided a scope of work and a valuation of \$29,000 for the replacement of the detached garage. Based on the property's designation as *High Contributing*, the building permit fees would be eligible for a 100.00% reduction under the *Building Permit Fee Waiver* program. The estimated building permit fees for this project is as follows:

PERMIT	FEE
ACCESSORY BUILDING	\$ 348.75
ACCESSORT BOILDING	\$0.80/SF UP TO 225 SF + \$0.45/SF OVER 225 SF (MINIMUM FEE: \$50.00)

Should the Historic Preservation Advisory Board (HPAB) approve the request, the total *Building Permit Fee Waiver* request would be for \$348.75. Staff should note that requests for *Building Permit Fee Waivers* are discretionary decisions for the Historic Preservation Advisory Board (HPAB), and -- *in this case* -- the proposed project (*i.e. a new detached garage*) is <u>not</u> for <u>rehabilitation</u> and <u>restoration</u> purposes for the *High Contributing Property*; however, the request would remove a dilapidated structure on the subject property, which does warrant consideration. Should the Historic Preservation Advisory Board (HPAB) have any questions concerning the applicant's request, staff and the applicant will be present at the <u>February 20, 2025</u> meeting.

	BOARI City of Roc	nd Zoning Department ad Street		DVISORY	NOTE: THE APPLICA THE CITY UNTIL THE DIRECTOR OF DATE	E NUMBER: ATION IS NOT CONSIDERED ACCEPTED BY E PLANNING DIRECTOR HAS SIGNED BELOW.
APPLICATION: CERTIFICATE OF AP LOCAL LANDMARK E BUILDING PERMIT W SMALL MATCHING G SPECIAL DISTRICTS [SE OLD TOWN ROCKWA PLANNED DEVELOP SOUTHSIDE RESIDE DOWNTOWN (DT) DI	EVALUATION & DE JAIVER & REDUCT RANT APPLICATION ELECT APPLICABLEJ: ALL HISTORIC (OT MENT DISTRICT 5 INTIAL NEIGHBOR	SIGNÁTION ION PROGRAM ON R) DISTRICT		LANDMARKED	STATUS (SELECT APPLIC/ PROPERTY SUTING PROPERTY RIBUTING PROPERTY UTING PROPERTY UTING PROPERTY UTING PROPERTY JSE OF THE SUBJECT	(
PROPERTY INFO		LEASE PRINT]				
ADDRESS	505 U	UILLIAMS ST.				
SUBDIVISION					LOT	B BLOCK 12
		INFORMATION [PLEASE PF	RINT/CHEO	K THE PRIMARY CON	ITACT/ORIGINAL SIGI	NATURES ARE REQUIRED]
		RIMARY CONTACT? 🔀 YES 🔲 I				
KI CHECK THIS BOX	IF OWNER AND	APPLICANT ARE THE SAME.	[OTHER, SPECIFY	/:	
OWNER(S) NAME	KEVIN N	ACHEELY		APPLICANT(S) NAM	E	
ADDRESS	505 WI	LLIAMS ST.		ADDRES	S	
PHONE	ROCKWA 972-800	L, TK		PHON E-MAI		
		OR EVALUATION REQI	UEST m	PI FASE PRINTI		
CONSTRUCTION TYPE (EXTERIOR ALTERATION		N CONSTRUCTION HER, SPECIFY:		
ESTIMATED COST OF CO	ONSTRUCTION/DE	MOLITION OF THE PROJECT (IF A	PPLICABL	E): \$ 22, 0	000	
FOR LOCAL LANDMARK	TEVALUATION & L T CONDITIONS, S	DESIGNATION REQUESTS INDICAT TATUS, CURRENT OR PAST USE(S	re any ai	DDITIONAL INFORMAT	ION YOU MAY HAVE	ORK THAT WILL BE PERFORMED ON SITE. CONCERNING THE PROPERTY, HISTORY, OF THE INTERIOR AND EXTERIOR OF THE
REPLACE	EHSTING	METAL SHINGL	E RO	of with co	MPOSITE	Rodf.
I ACKNOWLEDGE TH	AT I HAVE REA URTHERMORE,		AT ALL IN	FORMATION CONT		TRUE AND CORRECT TO THE BEST OF O BE PRESENT AT A PUBLIC HEARING
OWNER'S SIGNATUR	RE KA	m		APPLICANT'S SIGN	ATURE	

HISTORIC PRESERVATION ADVISORY BOARD APPLICATION . CITY OF ROCKWALL . 385 SOUTH GOLIAD STREET . ROCKWALL, 7X 75087 . [P] (972) 771-7745





City of Rockwall Planning & Zoning Department 385 S. Goliad Street Rockwall, Texas 75087 (P): (972) 771-7745

(W): www.rockwall.com

The City of Rockwall GIS maps are continually under development and therefore subject to change without notice. While we endeavor to provide timely and accurate information, we make no guarantees. The City of Rockwall makes no warranty, express or implied, including warranties of merchantability and fitness for a particular purpose. Use of the information is the sole responsibility of the user.



City of Rockwall Planning & Zoning Department 385 S. Goliad Street The City of Rockwall GIS maps are continually under development and therefore subject to change without notice. While we endeavor to provide timely and accurate information, we make no guarantees. The City of Rockwall makes no warranty, express or implied, including warranties of Rockwall, Texas 75087 merchantability and fitness for a particular purpose. Use of the information (P): (972) 771-7745 (W): www.rockwall.com is the sole responsibility of the user. ı Feet 55 0 110 220 330 440 LILLIAN ST **AUSTIN ST NASH ST** PARKS AVE KERNODLEST MARGARET ST N CLARK 66 Legend Z Subject Property E INTERURBAN ST 200 Foot Buffer **Notified Properties**

Case Number:	H2025-009
Case Name:	Building Permit Fee Waiver for a
	High Contributing Property
Case Type:	Historic
Zoning:	Single-Family 7 (SF-7) District
Case Address:	505 Williams Street



Date Saved: 1/31/2025 For Questions on this Case Call: (972) 771-7745 RICHARD HARRIS AND JUDY HARRIS FAMILY TRUST RICHARD AND JUDY HARRIS- TRUSTEES 210 GLENN AVENUE ROCKWALL, TX 75087

> RESIDENT 501 AUSTIN ST ROCKWALL, TX 75087

> RESIDENT 504 AUSTIN ST ROCKWALL, TX 75087

> RESIDENT 505 PARKS AVE ROCKWALL, TX 75087

UC RUBEN & EDITH CORTE DE 506 LILLIAN ST ROCKWALL, TX 75087

> DOROTIK DAVID W 509 PARKS AVE ROCKWALL, TX 75087

> RESIDENT 602 AUSTIN ST ROCKWALL, TX 75087

> DANIEL RODNEY 606 AUSTIN ST ROCKWALL, TX 75087

CAUBLE LINDA 301 S CLARK ST ROCKWALL, TX 75087

ROAN DOUGLAS RAY AND DEBORA J 501 WILLIAMS STREET ROCKWALL, TX 75087

> SUMBLIN BEN III ESTATE OF TONI YEAGER, GUARDIAN 504 PRESIDIO DR ROCKWALL, TX 75087

MCNEELY KEVIN AND ALLISON 505 WILLIAMS STREET ROCKWALL, TX 75087

YOUNG MOLLIE AND JAY CHANCE 507 PARKS AVENUE ROCKWALL, TX 75087

> RIDDELL CONNIE L 509 WILLIAMS ST ROCKWALL, TX 75087

PATRICIA EDWARDS REVOCABLE TRUST 602 WILLIAMS ST ROCKWALL, TX 75087

> WANAMAKER PARKS MDR LLC 708 AVALON DRIVE HEATH, TX 75032

RESIDENT 406 WILLIAMS ST ROCKWALL, TX 75087

RYAN GARY S AND CONSTANCE E 502 WILLIAMS ST ROCKWALL, TX 75087

CROW CAROL RICHARDSON 504 WILLIAMS ROCKWALL, TX 75087

> FOLEY MICHELLE 506 AUSTIN ST ROCKWALL, TX 75087

THOMISON JEREMY & JULIE JAMES 507 WILLIAMS STREET ROCKWALL, TX 75087

FRASIER MICHAEL H AND HEATHER C 510 WILLIAMS ROCKWALL, TX 75087

> LOFLAND JANA J 603 AUSTIN ST ROCKWALL, TX 75087

SHIPMAN CLAY 742 RIDGE HOLLOW RD HEATH, TX 75032

PUBLIC NOTICE

Property Owner and/or Resident of the City of Rockwall:

You are hereby notified that the Historic Preservation Advisory Board will consider the following application:

Case No. H2025-009: Building Permit Fee Waiver for a Detached Garage at 505 Williams Street

Hold a public hearing to discuss and consider a request by Kevin McNeely for the approval of a <u>Building Permit Fee Waiver</u> for a Detached Garage on a High Contributing Property being a 0.27-acre parcel of land identified as Lot B, Block 12, F&M Addition, City of Rockwall, Rockwall County, Texas, situated within the Old Town Rockwall (OTR) Historic District, zoned Single-Family 7 (SF-7) District, addressed as 505 Williams Street, and take any action necessary.

For the purpose of considering the effects of such a request, the Historic Preservation Advisory Board will hold a public hearing on <u>Thursday, February 20, 2025 at</u> 6:00 PM. This hearing will be held in the City Council Chambers at City Hall, 385 S. Goliad Street.

As an interested property owner, you are invited to attend these meetings. If you prefer to express your thoughts in writing please return the form to:

Angelica Guevara Rockwall Planning and Zoning Dept. 385 S. Goliad Street Rockwall, TX 75087

You may also email your comments to the Planning Department at planning@rockwall.com. If you choose to email the Planning Department please include your name and address for identification purposes.

Your comments must be received by <u>Thursday, February 20, 2025 at 4:00 PM</u> to ensure they are included in the information provided to the Historic Preservation Advisory Board.

Sincerely,

Ryan Miller, AICP Director of Planning & Zoning

- - PLEASE RETURN THE BELOW FORM

Case No. H2025-009: Building Permit Fee Waiver for a Detached Garage at 505 Williams Street

Please place a check mark on the appropriate line below:

I am in favor of the request for the reasons listed below.


I am opposed to the request for the reasons listed below.

Name:

Address:

Tex. Loc. Gov. Code, Sec. 211.006 (d) If a proposed change to a regulation or boundary is protested in accordance with this subsection, the proposed change must receive, in order to take effect, the affirmative vote of at least three-fourths of all members of the governing body. The protest must be written and signed by the owners of at least 20 percent of either: (1) the area of the lots or land covered by the proposed change; or (2) the area of the lots or land immediately adjoining the area covered by the proposed change and extending 200 feet from that area.

PLEASE SEE LOCATION MAP OF SUBJECT PROPERTY ON THE BACK OF THIS NOTICE



Re: Case H2025-008 ,H2025-006 and H2025 -009

From connie62ryan@yahoo.com <connie62ryan@yahoo.com> Date Wed 2/12/2025 3:25 PM

To planning@rockwall.com <planning@rockwall.com>

We would like to also add that we approve of H2025-007 Any questions please call Connie at 972-971-9078 Sent from my iPad > On Feb 12, 2025, at 3:21 PM, connie62ryan@yahoo.com wrote: > > Angelica, > > Gary and Connie Ryan > 502 Williams St. > Rockwall, TX 78087 > > We are in favor of cases H2025-008, H2025-006 and H2025-009 building permits > for a roof replacement,COA and a small matching grant for the McNeely's at 505 Williams St. Rockwall, TX 75087. > If you have any questions please feel free to call Connie at 972-971-9078 > > Thank you, > Gary and Connie Ryan > > Sent from my iPad CAUTION: This email originated from outside of the organization. Do not click links or open attachments unless you recognize the sender and know the content is safe. CAUTION: This email originated from outside of the organization. Do not click links or open attachments unless you recognize the sender and know the content is safe.

Quote subtotal	\$20,689.77
Total	\$20,689.77

This Proposal Includes:

- Pull Permit (if applicable per city)

- Set Up of Property Protection System

- Complete Removal and Disposal of All Old Roofing Material

- Thorough Inspection and Replacement of Any Affected Decking

- Install New Synthetic Underlayment To Decking With 1" Cap Nails

- Install All New 1.5" x 1.5" Drip Edge

- Install Ice and Water Shield At All Roof-To-Wall Transitions and Valleys

- Install Starter Shingles at the Eave and Rake Edges of the Roof

- Install Chosen Shingles Using 6 Nails Per Shingle

- Install All New Ventilation Replacements, Color Matched To Shingle

- Install Bullet Boot Coverings to All Plumbing Vents, Color Matched To Shingle

- Install Chosen Hip and Ridge Cap Shingles

- Caulk and Seal All Penetrations


- Paint Vent Stacks, color Matched to Shingle

- Thorough Clean Up of Property, sweep yard with magnets

- File Directorii Warranty and Premium Savings Package for Client (if applicable)

- 10 Year Transferrable Workmanship Warranty from Tejas Roofworks

- Crews will maintain safety requirement at all times during the construction process



,

 \sim

AUTHORIZATION & UPGRADES

CLASS 3 ROOFING SYSTEM

\$20,689.77

Name: Allison McNeely Address: 505 Williams St, Rockwall, TX

٠......

. . . .

The following upgrades have been made available for your consideration on this roof. Please select your shingle color below prior to signing acceptance of your estimate.

Optional Upgrades

Description	Line total
CLASS 4 IR SHINGLES Install Class 4 impact resistant, architectural-style shingles	\$1,596.00
HIGH PROFILE RIDGE - Add dimension and style to any asphalt roofing system, high profile ridge is thicker and provides a cleaner, more finished look than the competition. Constructed of two layers laminated together, high profile ridge is a stronger and more durable product that will always hold its shape.	\$1,668.30
ATTIC BREEZE SOLAR VENT (35W) Equipped with a high-efficiency 35 watt monocrystalline solar panel and designed with proprietary UltraFlo® technology, the SFA model series offers both superior performance and durability, delivering up to 1775 CFM of airflow performance under full sun exposure. The SFA model series solar attic fans also come with an industry leading LIFETIME WARRANTY.	\$1,830.50
5" SEAMLESS GUTTERS & DOWNSPOUTS Install new 5" Seamless Gutters System. Helps protect your foundation and landscaping from roof run-off. Rust-free aluminum construction allows for easy maintenance	\$1,408.17
5" GUTTER GUARDS Homeowners choose gutter guard protection for one simple reason — it works. The patented design keeps leaves and debris out of gutters while allowing water to drain freely	\$1,250.49
Quote	\$20,689.77
Optional Upgrades	\$1,408.17
Final Price	\$22,097.94

Customer Comments / Notes

We want gutters and downspouts to be white

Color Selections

Shingle Color	
Frostone Grey	n an
Drip Edge Color	÷
Match Shingle Color	
Accessory and Paint Colors	
Match Shingle Color	* ,a

÷. "

 $\mathbb{N}_{\mathrm{res}}$



HHM ID 21686 505 WILLIAMS ST



Oct 2016

Image ID 21700



Coordinates: 32.9337536, -96.4558411

Street name WILLIAMS

Exterior wall materials Horizontal wood board Stories 1

Street type ST

IDENTIFICATION

Parcel ID 16552 Street number 505

DESCRIPTION

Type Building - Residential - Single-Family House - Bungalow Stylistic influences Craftsman

ROOF

Roof shape Cross-gabled Roof materials Pressed tin Number of chimneys 2

DOORS AND WINDOWS

Door types 2 Single door primary entrances Window types Double-hung

PORCH

Porch type Partial width Porch roof type Inset

HISTORY

Year built Ca. 1925 Source for year built Sanborn map

INTEGRITY

Alterations Doors replaced

RECOMMENDATIONS

Recommended NRHP designations	Recommended individually eligible for the NRHP, Recommended contributing to a NRHP district
designations	Recommended eligible as a local landmark, Recommended contributing to a local historic district

PRIOR DESIGNATIONS

Prior local designations High Contributing

Chimney locations Central, External, Internal, Side Chimney materials Brick

Window materials Wood

Porch support type Brick piers, Tapered box columns

Historic name

Priority ranking High

HHM ID 21686 505 WILLIAMS ST

IMAGES



Oct 2016

Image ID 21700



Oct 2016

Image ID 21701



